360-2019

CERTIFIED COPY OF ORDER

STATE OF MISSOURI

August Session of the July Adjourned

Term. 2019

County of Boone

ea.

In the County Commission of said county, on the

29th

day of

August

20 19

the following, among other proceedings, were had, viz:

Now on this day, the County Commission of the County of Boone does hereby recognize the Boone County Sheriff's Department for its commitment to running a constitutionally safe facility and for being a leader in the State of Missouri in the area of jail operations.

Done this 29th day of August 2019.

ATTEST:

Brianna L. Lennon

Clerk of the County Commission

Daniel K. Atwill

Presiding Commissioner

Fred J. Parry 0
District I Commissioner

Janet M. Thompson

District II Commissioner

PROCLAMATION RECOGNIZING THE BOONE COUNTY SHERIFF'S DEPARTMENT FOR ACCREDITATION BY THE NATIONAL INSTITUTE FOR JAIL OPERATIONS

Whereas,

on August 8, 2019, the Boone County Sheriff's Department became the first jail in the state of Missouri

·	and the first county jail in the jurisdiction of the Eighth United States District Court, to successfully meet accreditation requirements through the National Institute for Jail Operations (NIJO); and		
Whereas,	through the accreditation process, the Sheriff's Department recognized what it did well, as well as where it could improve, and took the opportunity to make changes that would ultimately enhance the facility's operation, increase professionalism and proactively serve to protect against liability and other risk management issues; and		
Whereas,	accreditation through NIJO recognizes the hard work the department's detention branch has done to reach this goal, as well as the hard work done every day to run a facility that is safe for the community the jail staff and the detainees; and		
Whereas,	by bringing policies and procedures up to the high standards held by NIJO, the Sheriff's Department has taken great strides toward decreasing liability to staff, the department and the taxpayers of Boone County.		
Therefore,	the Boone County Commission does hereby recognize the Boone County Sheriff's Department for being a leader in the state of Missouri in the area of jail operations, for its commitment to running a constitutionally safe facility and for its willingness to do the hard work to earn such a distinguished accreditation.		
IN TESTIM	IONY WHEREOF, this 29th day of August, 2019.		
	Daniel K. Atwill, Presiding Commissioner		
	Fred J. Parry, District I Commissioner		
ATTEST:	Janet M. Thompson, District II Commissioner		
Brianna L. Le	ennon, County Clerk		

36/-2019

CERTIFIED COPY OF ORDER

STATE OF MISSOURI

August Session of the July Adjourned

Term. 2019

County of Boone

J ea.

In the County Commission of said county, on the

29th

day of

August

20 19

the following, among other proceedings, were had, viz:

Now on this day, the County Commission of the County of Boone does hereby authorize the Presiding Commissioner to sign the attached Finding of Public Nuisance and Order for Abatement of a public nuisance located at 1363 E Wagon Trail Heights, parcel #12-401-18-03-004.00 01.

Done this 29th day of August 2019.

ATTEST:

Brianna L. Lennon

Clerk of the County Commission

Daniel K. Atwill
Presiding Commission

Fred J. Parry

District I Commissioner

Janet M. Thompson

District II Commissioner

BEFORE THE COUNTY COMMISSION OF BOONE COUNTY, MISSOURI

In Re: Nuisance Abatement)	August Session
1363 E. Wagon Trail)	July Adjourned
Heights)	Term 2019
Columbia, MO)	Commission Order No. 301-2019

FINDING OF PUBLIC NUISANCE AND ORDER FOR ABATEMENT

NOW on this 29th day of August 2019, the County Commission of Boone County, Missouri met in regular session and entered the following findings of fact, conclusions of law and order for abatement of nuisance:

Findings of Fact and Conclusions of Law

The County Commission finds as fact and concludes as a matter of law the following:

- 1. The Boone County Code of Health Regulations (the "Code") are officially noticed and are made a part of the record in this proceeding.
- 2. The City of Columbia/Boone County Health Department administrative record is made a part of the record in this proceeding and incorporated herein by reference. In addition, any live testimony of the official(s) of the department and other interested persons are made a part of the record in this proceeding.
- 3. A public nuisance exists described as follows: junk, trash, rubbish, garbage, discarded furniture and other refuse and growth of weeds in excess of twelve inches high on the premises.
- 4. The location of the public nuisance is as follows: 1363 E. Wagon Trail Heights, Wagon Trail Heights Subdivision, Lot 4, Survey 392-833, a/k/a parcel# 12-401-18-03-004.00 01, Section 18, Township 49, Range 12 as shown in deed book 4698 page 0157, Boone County.
- 5. The specific violation of the Code is: junk, trash, rubbish, garbage, discarded furniture and other refuse in violation of section 6.5 of the Code and growth of weeds in excess of twelve inches high in violation of section 6.7 of the Code.
- 6. The Health Director's designated Health Official made the above determination of the existence of the public nuisance at the above location. Notice of that determination and the requirement for abatement was given in accordance with section 6.10.1 of the Code on the 29th day of June to the lien holder and on the 23rd day of July to the property owner.
- 7. The above described public nuisance was not abated. As required by section 6.10.2 of the Code, the property owner was given notice of the hearing conducted this date before the Boone County Commission for an order to abate the above nuisance at government expense with the cost and expense thereof to be charged against the above described property as a special tax bill and added to the real estate taxes for said property for the current year.
- 8. No credible evidence has been presented at the hearing to demonstrate that no public

nuisance exists or that abatement has been performed or is unnecessary; accordingly, in accordance with section 6.10.2 of the Code and section 67.402, RSMo, the County Commission finds and determines from the credible evidence presented that a public nuisance exists at the above location which requires abatement and that the parties responsible for abating such nuisance have failed to do so as required by the Health Director or Official's original order referred to above.

Order For Abatement Chargeable As a Special Assessment To The Property

Based upon the foregoing, the County Commission hereby orders abatement of the above described public nuisance at public expense and the Health Director is hereby authorized and directed to carry out this order.

It is further ordered and directed that the Health Director submit a bill for the cost and expense of abatement to the County Clerk for attachment to this order and that the County Clerk submit a certified copy of this order and such bill to the County Collector for inclusion as a special assessment on the real property tax bill for the above described property for the current year in accordance with section 67.402, RSMo.

WITNESS the signature of the presiding commissioner on behalf Boone County Commission on the day and year first above written.

Boone County, Missouri

By Boone County Commission

Presiding Commissioner

ATTEST:

Boone County Clerk

Photographs taken 8/9/19 @ ~ 10:10 am 1363 E. Wagon Trail Heights





Dan Johnson Rentals/Hawthorn Bank 1363 E. Wagon Trail Heights Health Department nuisance notice - timeline

6/24/19:	citizen complaint received
6/25/19:	initial inspection conducted
6/28/19:	notice of violation notices sent to owner and lien holder, return receipt requested – owner notice never claimed
6/29/19:	lien holder notice claimed
7/23/19:	owner notice posted in local newspaper
8/9/19:	reinspection conducted – violation not abated - photographs taken at ~ 10:10 am
8/13/19:	hearing notice sent





HEARING NOTICE

Dan Johnson Rentals LLC PO Box 7057 Columbia, MO 65206

An inspection of the property you own located at 1363 E. Wagon Trail Heights (parcel # 12-401-18-03-004.00 01) was conducted on June 25, 2019 and revealed junk, trash, rubbish, garbage, discarded furniture and other refuse and growth of weeds in excess of twelve inches high on the premises. This condition was declared to be a nuisance and a violation of Boone County Public Nuisance Ordinance Section 6.5 and 6.7.

You are herewith notified that the a hearing will be held before the County Commission on Thursday, August 29, 2019 at 1:30 p.m. in the County Commission Chambers at the Boone County Government Center, 801 E. Walnut Street, Columbia, Missouri. The purpose of this hearing will be to determine whether a violation exists. If the County Commission determines that a violation exists, it will order the violation to be abated.

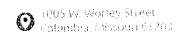
If the nuisance is not removed as ordered, any property contributing to the nuisance is deemed forfeited, and the County Commission may have the nuisance seized, removed, and abated. All costs of seizure, removal, and abatement, plus administrative fees, will be assessed against the property in a tax bill. If the above nuisance condition has been corrected prior to the hearing, you do not have to appear for the hearing.

The purpose of these ordinances is to create and maintain a cleaner, healthier community. If you have any questions, please do not hesitate to contact our office. If you are not the owner or the person responsible for the care of this property, please call our office at the number listed at the bottom of this letter.

Sincerely, ///////	
Kristine N. Vellema Environmental Public Health Speciali	S

August 2019 by Bur













HEARING NOTICE

Hawthorn Bank Columbia Branch 1110 Club Village Drive Columbia, MO 65203

An inspection of the property you hold a lien on located at 1363 E. Wagon Trail Heights (parcel # 12-401-18-03-004.00 01) was conducted on June 25, 2019 and revealed junk, trash, rubbish, garbage, discarded furniture and other refuse and growth of weeds in excess of twelve inches high on the premises. This condition was declared to be a nuisance and a violation of Boone County Public Nuisance Ordinance Section 6.5 and 6.7.

You are herewith notified that the a hearing will be held before the County Commission on Thursday, August 29, 2019 at 1:30 p.m. in the County Commission Chambers at the Boone County Government Center, 801 E. Walnut Street, Columbia, Missouri. The purpose of this hearing will be to determine whether a violation exists. If the County Commission determines that a violation exists, it will order the violation to be abated.

If the nuisance is not removed as ordered, any property contributing to the nuisance is deemed forfeited, and the County Commission may have the nuisance seized, removed, and abated. All costs of seizure, removal, and abatement, plus administrative fees, will be assessed against the property in a tax bill. If the above nuisance condition has been corrected prior to the hearing, you do not have to appear for the hearing.


The purpose of these ordinances is to create and maintain a cleaner, healthier community. If you have any questions, please do not hesitate to contact our office. If you are not the owner or the person responsible for the care of this property, please call our office at the number listed at the bottom of this letter.

Sincerely. Mii //h

Kristine N. Vellema

Environmental Public Health Specialist

This notice deposited in the U.S. Mail, first class postage paid on the ______ day of









AFFIDAVIT OF PUBLICATION

STATE OF MISSOURI) ss. County of Boone)

I, Hailee Hansen, being duly sworn according to law, state that I am one of the publishers of the Columbia Daily Tribune, a daily newspaper of general circulation in the County of Boone, State of Missouri, where located; which newspaper has been admitted to the Post Office as periodical class matter in the City of Columbia, Missouri, the city of publication; which newspaper has been published regularly and consecutively for a period of three years and has a list of bona fide subscribers, voluntarily engaged as such, who have paid or agreed to pay a stated price for a subscription for a definite period of time, and that such newspaper has complied with the provisions of Section 493.050, Revised Statutes of Missouri 2000, and Section 59.310, Revised Statutes of Missouri 2000. The affixed notice appeared in said newspaper on the following consecutive issues:

1st insertion	July 23, 2019
2nd Insertion	
3rd Insertion	
4th Insertion	
5th Insertion	
6th Insertion	
7th Insertion	
8th Insertion	
9th Insertion	
10th Insertion	
11th Insertion	
12th Insertion	
13th Insertion	
14th Insertion	
15th Insertion	
16th Insertion	
17th Insertion	
18th Insertion	
19th Insertion	
20th Insertion:	
21st Insertion:	
22nd Insertion:	
\$67.43	By:
Printer's Fee	Hailee Hansen
scribed & sworn to befo	are me this day of (\ackled Ackled 2019



SANDRA L. ROTHER
My Commission Expires
September 9, 2019
Boone County
Commission #15638071

Notary Public

NOTICE OF DECLARATION OF PUBLIC NUISANCE AND ORDER OF ABATEMENT

Dan Johnson Rentals LLC PO Box 7057

Columbia, MO 65205

In accordance with section 67.402 RSMo and section 6.10, Boone County Code of Health Regulations, the undersigned gives notice to the above named persons or entities that the following described real property is hereby declared to contain the following described public nuisance which is ordered abated within 15 days of the date of this notice, and that if such abatement does not occur, then such nuisance may be ordered abated by the action of the Columbia/Boone County Department of Public Health, with the cost thereof to be the subject of a special tax bill against the property subject to abatement.

Property Description: Wagon Trail Heights Subdivision, Lot 4, Survey 392-833 a/k/a 1363 E. Wagon Trail Heights as shown by deed book 4698 page 0157

Type of Nuisance: growth of weeds in excess of twelve inches high and junk, trash, rubbish, garbage, discarded furniture and other refuse

The above named persons are further notified that if they fail to abate such nuisance within the time specified in this notice, or fail to appeal this declaration of public nuisance and order of abatement within the time permitted for abatement specified in this notice, then a public hearing shall be conducted before the Boone County Commission, Commission Chambers, 801 E. Walnut, Columbia MO 65201, at a time and date determined by the Commission, and the County Commission will make findings of fact, conclusions of law and a final decision concerning the public nuisance and order of abatement set forth herein. For information concerning these proceedings, contact the Columbia/Boone Department of Public Health, 1005 W. Worley Street, Columbia, MO 65203.

Date of Declaration, Order and Publication: July 17, 2019

Stephanie Browning, Director, Columbia/Boone County Department of Public Health

INSERTION DATE: July 23, 2019





NOTIFICATION OF DETERMINATION OF PUBLIC HEALTH HAZARD AND/OR NUISANCE AND ORDER FOR ABATEMENT

Hawthorn Bank Columbia Branch 1110 Club Village Drive Columbia, MO 65203

An inspection of the property you hold a lien on located at 1363 E. Wagon Trail Heights (parcel # 12-401-18-03-004.00 01) was conducted on June 25, 2019 and revealed growth of weeds in excess of twelve inches high on the premises.

This condition is hereby declared to be a nuisance. You are herewith notified that you must begin correcting this condition within 7 days of receipt of this notice and order and that if the above nuisance condition has not been fully corrected within 15 days after the receipt of this notice, an additional enforcement action will result for violation of Boone County Public Nuisance Ordinance Section 6.7. A reinspection will be conducted at the end of the 15-day period. If the above nuisance condition has not been fully corrected by that time, a hearing before the Boone County Commission will be called to determine whether a violation exists. If the County Commission determines that a violation exists and the nuisance has not been removed as ordered under this notice, any property contributing to the nuisance is deemed forfeited, and the County Commission may have the nuisance seized, removed, and abated with the cost of such seizure, removal and abatement, plus administrative fees, charged against the property in a tax bill. In addition, a complaint may be filed against you in Circuit Court. If the above nuisance condition has been corrected within the 15-day period, no further action is necessary.

The purpose of these ordinances is to create and maintain a cleaner, healthier community. If you have any questions, please do not hesitate to contact our office. If you are not the owner or the person responsible for the care of this property, please call our office at the number listed at the bottom of this letter. Your cooperation is greatly appreciated.

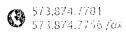
Sincerely,

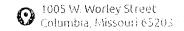
Kristine N. Vellema

Environmental Public Health Specialist

This notice deposited in the U.S. Mail certified, return receipt requested on the _______ day of

2019 by Dur.













NOTIFICATION OF DETERMINATION OF PUBLIC HEALTH HAZARD AND/OR NUISANCE AND ORDER FOR ABATEMENT

Hawthorn Bank Columbia Branch 1110 Club Village Drive Columbia, MO 65203

An inspection of the property you hold a lien on located at 1363 E. Wagon Trail Heights (parcel # 12-401-18-03-004.00 01) was conducted on June 25, 2019 and revealed junk, trash, rubbish, garbage, discarded furniture and other refuse on the premises.

This condition is hereby declared to be a nuisance. You are herewith notified that you must begin correcting this condition within 7 days of receipt of this notice and order and that if the above nuisance condition has not been fully corrected within 15 days after the receipt of this notice, an additional enforcement action will result for violation of Boone County Public Nuisance Ordinance Section 6.5. A reinspection will be conducted at the end of the 15-day period. If the above nuisance condition has not been fully corrected by that time, a hearing before the Boone County Commission will be called to determine whether a violation exists. If the County Commission determines that a violation exists and the nuisance has not been removed as ordered under this notice, any property contributing to the nuisance is deemed forfeited, and the County Commission may have the nuisance seized, removed and abated with the cost of such seizure, removal and abatement, plus administrative fees, charged against the property in a tax bill. In addition, a complaint may be filed against you in Circuit Court. If the above nuisance condition has been corrected within the 15-day period, no further action is necessary.

The purpose of these ordinances is to create and maintain a cleaner, healthier community. If you have any questions, please do not hesitate to contact our office. If you are not the owner or the person responsible for the care of this property, please call our office at the number listed at the bottom of this letter. Your cooperation is greatly appreciated.

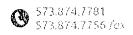
Sincerely,

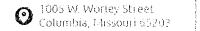
Kristine N. Vellema

Environmental Public Health Specialist

This notice deposited in the U.S. Mail certified, return receipt requested on the ZB day of

2019 by Dur.









CERTIFIED MAIL® RECEIPT

Domestic Mail Only

For delivery information, visit our website at www.usps.com®

Certified Mail Fee

Extra Services & Fees (check box, add fee as popropriate)

Return Receipt (nardcopy)

Return Receipt (electronic)

Certified Mail Restricted Delivery

Adult Signature Required

Adult Signature Restricted Delivery \$

Fostage

Separt To

Street and Api No. or FO Box No.

PS Form 3800, April 2015 FSN 7530 02 000-9047. See Reverse for Instructions

SENDER: COMPLETE THIS SECTION	COMPLETE THIS SECTION ON DELIVERY	
■ Complete items 1, 2, and 3. ■ Print your name and address on the reverse so that we can return the card to you. ■ Attach this card to the back of the mailpiece, or on the front if space permits. 1. Article Addressed to: Hawthorn Ram Columbia Romand I Columbia Romand Col	A. Signature Agent Addressee Received by (Printed Name) C. Date of Delivery C. Date of Delivery B. Is delivery address different from item 1? If YES, enter delivery address below: No	
9590 9402 4574 8278 3500 21 2. Article Number (Transfer from service label) 7018 0040 0000 9884 6043	3. Service Type □ Adult Signature □ Adult Signature Restricted Delivery □ Certified Mail® □ Certified Mail Restricted Delivery □ Collect on Delivery □ Collect on Delivery Restricted Delivery □ Collect on Delivery Restricted Delivery □ Insured Mail Restricted Delivery (over \$500)	TM I
PS Form 3811, July 2015 PSN 7530-02-000-9053	Domestic Return Recei	ρt



Kristine Vellema < kris.vellema@como.gov>

Re: County Nusiance

1 message

Kristine Vellema < Kris. Vellema@como.gov>

Mon, Jun 24, 2019 at 4:58 PM

To: Kala Tomka < Michala. Wekenborg@como.gov>

Cc: Garth Baker <garth.baker@como.gov>

I don't, but it reminded me that Janet Thompson asked us to go look at the hoarder on Wagon Trail Heights the other day. I can go look at both of them.

On Mon, Jun 24, 2019 at 4:34 PM Kala Tomka < Michala. Wekenborg@como.gov > wrote: This address sounds familiar - either of you have anything on this?

----- Forwarded message -----

From: Donna Rivers < Donna. Rivers@como.gov>

Date: Mon, Jun 24, 2019 at 4:30 PM

Subject: County Nusiance

To: Kala Wekenborg-Tomka < Michala. Wekenborg@como.gov>

6151 N Wagon Trail Rd - furniture, garbage, trash bags, and tires in front yard, easily seen from the street.

Anonymous

Donna Rivers Senior Administrative Support Assistant **Environmental Health** Columbia/Boone County Department of Public Health and Human Services 1005 W Worley, Columbia MO 65203 573-874-7346

Kala W. Tomka, MHA Environmental Public Health Supervisor Columbia/Boone County Public Health and Human Services 573.874.7346 www.gocolumbiamo.com

Tom Schauwecker Assessor

Parcel 12-401-18-03-004.00 01

Property Location 1363 E WAGON TRAIL HEIGHTS

City

Road COMMON ROAD DISTRICT (CO)

School HALLSVILLE (R4)

Library COL BC LIBRARY (L4)

BOONE COUNTY (F1) Fire

Owner

DAN JOHNSON RENTALS LLC

Subdivision Plat Book/Page

Address

PO BOX 7057

City, State, Zip COLUMBIA, MO 65205

Section/Township/Range

18 49 12

Care Of

Legal Description

WAGON TRAIL HEIGHTS

LOT 4 SUR 392-833

Lot Size

 60.00×100.00

Irregular Shape

Deeded Acreage

.00

Calculated Acreage

.00

Deed Book/Page

4698 0157 2303 0037

CURRENT APPRAISED

CURRENT ASSESSED

Type

Total

Type

RESIDENTIAL

23,220

RESIDENTIAL 4,411

Totals

23,220

Totals

4,411

RESIDENCE DESCRIPTION

Year Built 1971 (ESTIMATE)

Use 850

Basement CRAWL SPACE (2)

Attic NONE (1)

Bedrooms 3

Main Area 912

Full Bath 1

Finished Basement Area 0

Half Bath 0

Total Rooms 5

Total Square Feet 912

Boone County Assessor

801 E. Walnut St., Rm 143 Columbia, MO 65201-7733

Office (573) 886-4251

(573) 886-4254

Boone County

Recorded in Boone County, Missouri

Unofficialnstrument#2017000087 Book: 4698 Pa Page: 157

Instrument Type: QTCL Recording Fee: \$30.00 \$

No. of Pages:

-----[Space Above This Line For and Recording Data]-----

QUIT CLAIM DEED

THIS DEED, Made and entered into this 1st of January, 2017, by and between: Daniel E. Johnson, also known as Daniel Johnson, also known as Dan Johnson, a single person, party(ies) of the first part, of Boone County, State of Missouri, grantor(s), and Dan Johnson Rentals, LLC, a Missouri Limited Liability Company, party(ies) of the second part, of Boone County, State of Missouri, grantee(s). Grantee's mailing address is: PO Box 7057 Columbia, Missouri 65205

WITNESSETH, that the said party or parties of the first part, for and in consideration of the sum of One Dollar and other valuable considerations paid by the said party or parties of the second part, the receipt of which is hereby acknowledged, does or do by these presents Remise, Release and forever Quit Claim unto the said party or parties of the second part the following described Real Estate, situated in the County of Boone, and State of Missouri, to wit:

LOT NINETY-NINE (99) OF PARKADE HILLS ADDITION NUMBER THREE (3) AS SHOWN BY THE PLAT RECORDED IN PLAT BOOK 5, PAGE 75, RECORDS OF BOONE COUNTY, MISSOURI.

AND

LOT FOUR (4) OF WAGON TRAIL HEIGHTS AS SHOWN BY THE SURVEY RECORDED IN BOOK 392, PAGE 833, BOONE COUNTY, MISSOURI RECORDS.

AND

A PART OF LOT FIFTY-ONE (51) IN E.C. MORE'S SUBDIVISION OF ONE HUNDRED FIFTY-ONE (151) ACRES IN THE SOUTH PART OF THE SOUTHWEST FRACTIONAL QUARTER (SWF 1/2) OF SECTION SIX (6), TOWNSHIP FORTY-EIGHT (48) NORTH, RANGE TWELVE (12) WEST, OF THE FIFTH (5TH) PRINCIPAL MERIDIAN, AND NOW BEING LOCATED IN THE CITY OF COLUMBIA, BOONE COUNTY, MISSOURI, DESCRIBED AS FOLLOWS: BEGINNING AT A POINT ON THE WEST LINE OF STONE AVENUE AS DESCRIBED IN DEED FOR STREET PURPOSES AT PAGE 194 OF BOOK 251 IN THE OFFICE OF THE RECORDER OF DEEDS IN SAID LOT FIFTY-ONE (51) A DISTANCE OF FIVE HUNDRED NINETY-SIX (596) FEET NORTH OF THE NORTHEAST CORNER OF LOT FIFTY-THREE (53) IN SAID SUBDIVISION, THENCE WITH THE WEST LINE OF STONE AVENUE NORTH FIFTY-THREE (53) FEET, THENCE PARALLEL OT THE SOUTH LINE OF LOT FIFTY-ONE (51) WEST ONE HUNDRED FORTY (140) FEET TO THE WEST LINE OF LOT FIFTY-ONE (51), THENCE WITH SAID WEST LINE OF

Boone County, Missouri NO JAN 03 2017

LOT FIFTY-ONE (51) SOUTH FOR THE SAME FEB CHERGE PASSIONE HUNDRED FORTY (140) FEET TO THE POINT OF BEGINNING.

AND

LOTS ONE (1), TWO (2), AND THREE (3) OF UNITED PENTECOSTAL SUBDIVISION IN THE CITY OF COLUMBIA, MISSOURI, AS SHOWN BY THE PLAT THEREOF RECORDED IN PLAT BOOK 28, PAGE 1, RECORDS OF BOONE COUNTY, MISSOURI.

AND

LOT NUMBER TWO (2) OF R.E. RICE-MURRELL WILSON SUBDIVISION AS DESCRIBED BY A SURVEY RECORDED IN BOOK 343, PAGE 110 OF THE RECORDS OF BOONE COUNTY, MISSOURI AND BEING PART OF TRACT 3 OF SURVEY RECORDED IN BOOK 279, PAGE 537, RECORDS OF BOONE COUNTY, MISSOURI, SITUATED IN THE NORTHEAST QUARTER OF SECTION 4, TOWNSHIP 48 NORTH, RANGE 12 WEST, IN BOONE COUNTY, MISSOURI.

AND

THE WEST 60 FEET OF THE SOUTH 150 FEET OF LOT THIRTY (30) in J.A. STEWART'S ADDITION TO THE CITY OF COLUMBIA, BOONE COUNTY, MISSOURI.

AND

LOT FORTY-SIX (46) OF TRAIL RIDGE SUBDIVISION BLOCK THREE (3) IN THE CITY OF COLUMBIA, BOONE COUNTY, MISSOURI, AS SHOWN BY THE PLAT THEREOF RECORDED IN PLAT BOOK 39, PAGE 98, RECORDS OF BOONE COUNTY, MISSOURI.

Subject to Easements and Restrictions of record.

TO HAVE AND TO HOLD THE SAME, together with all rights, immunities, privileges and appurtenances to the same belonging, unto the said party or parties of the second part, and their heirs and assigns, FOREVER; so that neither the said party or parties of the first part, nor their heirs, nor any other person or persons for them or in their name-on behalf, shall or will hereafter claim or demand any right or title to the aforesaid premises or any part thereof but they and every one of them shall, by these presents, be excluded and forever barred.

IN WITNESS WHEREOF, the said party or parties of the first part has or have hereunto set their hand or hands the day and year first above written.

Ву:	23	
•	Daniel E. Johnson	

Boone County, Missouri

BOONE COUNTY NO JAN 03 2017

Unofficial Document

STATE OF MISSOURI)
COUNTY OF BOONE) ss.
COUNTY OF BOONE)
0	
On this $\mathcal{I}^{\mathcal{H}^{\mu}}$ day of Decem	aber, 2016, before me personally appeared Daniel E. Johnson, also known as
	n as Dan Johnson, a single person, to me known to be the person or persons
described in and who execut	ed the foregoing instrument and acknowledged that he/she/they executed the
same as his/her/their free act	
	EOF, I have hereunto set my hand and affixed my official seal at my office in
Columbia	Missouri, the day and year first above written.
	/]

Notary Public

Adam Plevyak
Notary Public - Notary Seal
My Commission Expires September 15, 2019
Boone County, State of Missouri
Commission # 15485477

Boone County, Missouri

Unofficial December 212/2018 * 09:12:55 AM

Recorded In Boone County, Missouri

Instrument #: 2018023286 Book: 4972

Instrument Type: DT Recording Fee: \$54.00 S

No. of Pages:

1. TITLE OF DOCUMENT:

Deed of Trust

2. DATE OF DOCUMENT:

November 30, 2018

3. GRANTOR(S):

DAN JOHNSON RENTALS LLC

4. GRANTEE(S):

HAWTHORN BANK

5. STATUTORY MAILING ADDRESS(ES):

GRANTOR'S ADDRESS: 19 E WALNUT ST SUITE H, COLUMBIA, MO 65203-4505

GRANTEE'S ADDRESS: COLUMBIA BRANCH, COLUMBIA, MO 65203

1110 CLUB VILLAGE DRIVE,

WHEN RECORDED MAIL TO: HAWTHORN BANK, ATTN: LOAN SERVICING, PO BOX 1845, JEFFERSON CITY, MO 65102

6. LEGAL DESCRIPTION:

Legal description of the property is set out on page 1.

7. REFERENCE BOOK AND PAGE(S):

CERTIFIED COPY OF ORDER

STATE OF MISSOURI

August Session of the July Adjourned

Term. 2019

County of Boone

In the County Commission of said county, on the

29th

day of

August

20 19

the following, among other proceedings, were had, viz:

Now on this day, the County Commission of the County of Boone does hereby authorize the Presiding Commissioner to sign the attached Finding of Public Nuisance and Order for Abatement of a public nuisance located at 1365 E Wagon Trail Heights, parcel #12-401-18-03-003.00 01.

Done this 29th day of August 2019.

ATTEST:

Brianna L. Lennon

Clerk of the County Commission

Daniel K. Afwill Presiding Commissioner

District I Commissioner

Janet M. Thompson

District II Commissioner

BEFORE THE COUNTY COMMISSION OF BOONE COUNTY, MISSOURI

In Re: Nuisance Abatement)	August Session
1365 E. Wagon Trail)	July Adjourned
Heights)	Term 2019
Columbia, MO)	Commission Order No. 362-2019

FINDING OF PUBLIC NUISANCE AND ORDER FOR ABATEMENT

NOW on this 29th day of August 2019, the County Commission of Boone County, Missouri met in regular session and entered the following findings of fact, conclusions of law and order for abatement of nuisance:

Findings of Fact and Conclusions of Law

The County Commission finds as fact and concludes as a matter of law the following:

- 1. The Boone County Code of Health Regulations (the "Code") are officially noticed and are made a part of the record in this proceeding.
- 2. The City of Columbia/Boone County Health Department administrative record is made a part of the record in this proceeding and incorporated herein by reference. In addition, any live testimony of the official(s) of the department and other interested persons are made a part of the record in this proceeding.
- 3. A public nuisance exists described as follows: growth of weeds in excess of twelve inches high on the premises.
- The location of the public nuisance is as follows: 1365 E. Wagon Trail Heights, Wagon Trail Heights Subdivision, Lot 3, Survey 392-833, a/k/a parcel# 12-401-18-03-003.00 01, Section 18, Township 49, Range 12 as shown in deed book 4748 page 0094, Boone County.
- 5. The specific violation of the Code is: growth of weeds in excess of twelve inches high in violation of section 6.7 of the Code.
- 6. The Health Director's designated Health Official made the above determination of the existence of the public nuisance at the above location. Notice of that determination and the requirement for abatement was given in accordance with section 6.10.1 of the Code on the 23rd day of July to the property owner.
- 7. The above described public nuisance was not abated. As required by section 6.10.2 of the Code, the property owner was given notice of the hearing conducted this date before the Boone County Commission for an order to abate the above nuisance at government expense with the cost and expense thereof to be charged against the above described property as a special tax bill and added to the real estate taxes for said property for the current year.
- 8. No credible evidence has been presented at the hearing to demonstrate that no public nuisance exists or that abatement has been performed or is unnecessary; accordingly, in accordance with section 6.10.2 of the Code and section 67.402, RSMo, the County Commission finds and determines from the credible evidence presented that a public

nuisance exists at the above location which requires abatement and that the parties responsible for abating such nuisance have failed to do so as required by the Health Director or Official's original order referred to above.

Order For Abatement Chargeable As a Special Assessment To The Property

Based upon the foregoing, the County Commission hereby orders abatement of the above described public nuisance at public expense and the Health Director is hereby authorized and directed to carry out this order.

It is further ordered and directed that the Health Director submit a bill for the cost and expense of abatement to the County Clerk for attachment to this order and that the County Clerk submit a certified copy of this order and such bill to the County Collector for inclusion as a special assessment on the real property tax bill for the above described property for the current year in accordance with section 67.402, RSMo.

WITNESS the signature of the presiding commissioner on behalf Boone County Commission on the day and year first above written.

Boone County, Missouri


By Boone County Commission

Presiding Commissioner

ATTEST:

Boone County Clerk

Photographs taken 8/9/19 @ ~ 10:10 am 1365 E. Wagon Trail Heights



Rebecca Lynn Davis 1365 E. Wagon Trail Heights Health Department nuisance notice - timeline

6/24/19:	citizen complaint received
6/25/19:	initial inspection conducted
6/28/19:	notice of violation notices sent to owner, return receipt requested – notice never claimed
7/23/19:	notice posted in local newspaper
8/9/19:	reinspection conducted – violation not abated - photographs taken at ~ 10:10 am
8/13/19:	hearing notice sent





HEARING NOTICE

Rebecca Lynn Davis 1365 E. Wagon Trail Heights Columbia, MO 65202

An inspection of the property you own located at 1365 E. Wagon Trail Heights (parcel # 12-401-18-03-003.00 01) was conducted on June 25, 2019 and revealed growth of weeds in excess of twelve inches high on the premises. This condition was declared to be a nuisance and a violation of Boone County Public Nuisance Ordinance Section 6.7.

You are herewith notified that the a hearing will be held before the County Commission on Thursday, August 29, 2019 at 1:30 p.m. in the County Commission Chambers at the Boone County Government Center, 801 E. Walnut Street, Columbia, Missouri. The purpose of this hearing will be to determine whether a violation exists. If the County Commission determines that a violation exists, it will order the violation to be abated.

If the nuisance is not removed as ordered, any property contributing to the nuisance is deemed forfeited, and the County Commission may have the nuisance seized, removed, and abated. All costs of seizure, removal, and abatement, plus administrative fees, will be assessed against the property in a tax bill. If the above nuisance condition has been corrected prior to the hearing, you do not have to appear for the hearing.

The purpose of these ordinances is to create and maintain a cleaner, healthier community. If you have any questions, please do not hesitate to contact our office. If you are not the owner or the person responsible for the care of this property, please call our office at the number listed at the bottom of this letter.

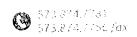
Sincerely, .

(Mu) () LL

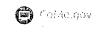
Kristine N. Vellema Environmental Public Health Specialist

This notice deposited in the U.S. Mail, first class postage paid on the ______ day of

Treust 2019 by Dul









AFFIDAVIT OF PUBLICATION

STATE OF MISSOURI) ss. County of Boone)

I, Hailee Hansen, being duly sworn according to law, state that I am one of the publishers of the Columbia Daily Tribune, a daily newspaper of general circulation in the County of Boone, State of Missouri, where located; which newspaper has been admitted to the Post Office as periodical class matter in the City of Columbia, Missouri, the city of publication; which newspaper has been published regularly and consecutively for a period of three years and has a list of bona fide subscribers, voluntarily engaged as such, who have paid or agreed to pay a stated price for a subscription for a definite period of time, and that such newspaper has complied with the provisions of Section 493.050, Revised Statutes of Missouri 2000, and Section 59.310, Revised Statutes of Missouri 2000. The affixed notice appeared in said newspaper on the following consecutive issues:

1st Insertion	July 23, 2019
2nd Insertion	
3rd Insertion	
4th Insertion	
5th Insertion	
6th Insertion	
7th Insertion	
8th Insertion	
9th Insertion	
10th Insertion	
11th Insertion	
12th Insertion	
13th Insertion	
14th Insertion	
15th Insertion	
16th Insertion	
17th Insertion	
18th Insertion	
19th Insertion	
20th Insertion:	
21st Insertion:	
22nd Insertion:	
\$66.52	By:



Printer's Fee

Subscribed & sworn to before me th

SANDRA L. ROTHER My Commission Expires September 9, 2019 Boone County Commission #15638071

Notary Public

NOTICE OF DECLARATION OF PUBLIC NUISANCE AND ORDER OF ABATEMENT

Rebecca Lynn Davis 1365 E. Wagon Trail Heights

Columbia, MO 65202

In accordance with section 67.402 RSMo and section 6.10, Boone County Code of Health Regulations, the undersigned gives notice to the above named persons or entities that the following described real property is hereby declared to contain the following described public nuisance which is ordered abated within 15 days of the date of this notice, and that if such abatement does not occur, then such nuisance may be ordered abated by the action of the Columbia/Boone County Department of Public Health, with the cost thereof to be the subject of a special tax bill against the property subject to abatement.

Property Description: Wagon Trail Heights Subdivision, Lot 3, Survey 392-833 a/k/a 1365 E. Wagon Trail Heights as shown by deed book 4748 page 0094

Type of Nuisance: growth of weeds in excess of twelve inches high

The above named persons are further notified that if they fail to abate such nuisance within the time specified in this notice, or fail to appeal this declaration of public nuisance and order of abatement within the time permitted for abatement specified in this notice, then a public hearing shall be conducted before the Boone County Commission, Commission Chambers, 801 E. Walnut, Columbia MO 65201, at a time and date determined by the Commission, and the County Commission will make findings of fact, conclusions of law and a final decision concerning the public nuisance and order of abatement set forth herein. For information concerning these proceedings, contact the Columbia/Boone Department of Public Health, 1005 W. Worley Street, Columbia, MO 65203.

Date of Declaration, Order and Publication: July 17, 2019

Stephanie Browning, Director, Columbia/Boone County Department of Public Health

INSERTION DATE: July 23, 2019



Kristine Vellema < kris.vellema@como.gov>

Re: County Nusiance

1 message

Kristine Vellema < Kris. Vellema@como.gov>

Mon, Jun 24, 2019 at 4:58 PM

To: Kala Tomka < Michala. Wekenborg@como.gov>

Cc: Garth Baker <garth.baker@como.gov>

I don't, but it reminded me that Janet Thompson asked us to go look at the hoarder on Wagon Trail Heights the other day. I can go look at both of them.

On Mon, Jun 24, 2019 at 4:34 PM Kala Tomka < Michala. Wekenborg@como.gov > wrote: This address sounds familiar - either of you have anything on this?

----- Forwarded message -----

From: Donna Rivers < Donna. Rivers@como.gov>

Date: Mon, Jun 24, 2019 at 4:30 PM

Subject: County Nusiance

To: Kala Wekenborg-Tomka < Michala. Wekenborg@como.gov>

6151 N Wagon Trail Rd - furniture, garbage, trash bags, and tires in front yard, easily seen from the street.

Anonymous

Donna Rivers Senior Administrative Support Assistant **Environmental Health** Columbia/Boone County Department of Public Health and Human Services 1005 W Worley, Columbia MO 65203 573-874-7346

Kala W. Tomka, MHA Environmental Public Health Supervisor Columbia/Boone County Public Health and Human Services 573.874.7346 www.gocolumbiamo.com

Tom Schauwecker Assessor

Parcel 12-401-18-03-003.00 01

Property Location 1365 E WAGON TRAIL HEIGHTS

City

City, State, Zip COLUMBIA, MO 65202

Road COMMON ROAD DISTRICT (CO)

School HALLSVILLE (R4)

Library COL BC LIBRARY (L4)

BOONE COUNTY (F1) Fire

Owner

DAVIS REBECCA LYNN

Subdivision Plat Book/Page

Address

1365 E WAGON TRAIL HEIGHTS

Section/Township/Range

18 49 12

Care Of

Legal Description

WAGON TRAIL HEIGHTS

LOT 3 SUR 392-833

Lot Size

60.00 × 100.00

Irregular Shape

Deeded Acreage

.00

Calculated Acreage

.00

Deed Book/Page

4748 0094 4737 0068 3362 0131 2870 0057

CURRENT APPRAISED

CURRENT ASSESSED

Type

Total

40,180

Type

Total

RESIDENTIAL

RESIDENTIAL 7,634

Totals 40,180 **Totals**

7,634

RESIDENCE DESCRIPTION

Year Built 1971 (ESTIMATE)

Use 850

Basement CRAWL SPACE (2)

Attic NONE (1)

Bedrooms 3

Main Area 912

Full Bath 1

Finished Basement Area 0

Half Bath 0

Total Rooms 5

Total Square Feet 912

Boone County Assessor

801 E. Walnut St., Rm 143 Columbia, MO 65201-7733 assessor@boonecountymo.org

(573) 886-4251 Office (573) 886-4254

Boone County, Missouri

Unofficial OCREGORDE Boone County, Missouri

Date and Time: 05/09/2017 at 12:45:18 PM

Instrument #: 2017009145 Book: 4748

Instrument Type: DC Recording Fee: \$27.00 E

No. of Pages:

RECORDER OF DEEDS CERTIFICATE **BOONE COUNTY, MISSOURI** EXEMPT DOCUMENT

This document has been recorded under exempt status pursuant to RSMo 59.310.4 and this certificate has been added to your document in compliance with the laws of the State of Missouri.



Nora Dietzel Recorder of Deeds 801 E. Walnut, Room 132 Columbia, Missouri 65201 573-886-4345

THIS PAGE HAS BEEN RECORDED AS THE FIRST PAGE OF YOUR DOCUMENT - DO NOT REMOVE THIS PAGE

CERTIF

MISSOURI

BOONE COUNTY MO MAY 09 2017

CERTIFICATION OF DEATH

date filed: MAY 5, UMOMICICIATE PORTUMENT, 013920

DECEDENT NAME: VIOLET V DAVIS

SEX: FEMALE

DATE OF DEATH:

APRIL 30, 2017

COUNTY

OF DEATH: BOONE

DATE OF BIRTH:

JANUARY 15, 1925

MARITAL

EVER IN

STATUS: WIDOWED

ARMED FORCES: NO

MENT OF HEALTH & SE

SOCIAL

SECURITY NUMBER:

RESIDENCE

ADDRESS:

1365 E WAGON TRAIL HEIGHTS

COLUMBIA, MISSOURI

SURVIVING SPOUSE:

(IF WIFE, MAIDEN NAME):

FUNERAL HOME: OLIVER FUNERAL HOME LLC

UNDERLYING CAUSE (ICD CODE):

MANNER: NATURAL

HYPERTENSION - YEARS

CHRONIC OBSTRUCTIVE PULMONARY DISEASE - YEARS

PULMONARY FIBROSIS - YEARS

ISSUED ON BEHALF OF MO DEPT HEALTH & SENIOR SERVICES: AUDRAIN

THIS IS A TRUE CERTIFICATION OF NAME AND DEATH FACTS AS RECORDED BY THE BUREAU OF VITAL RECORDS, JEFFERSON CITY, MISSOURI.

DATE ISSUED:

MAY 5, 2017

Craig B. Ward

State Registrar of Vital Statistics

ANY ALTERATION OF ERASURE VOIDS THIS CERTIFICATION.

Boone County, Missouri BOOKE COUNTY NO MAY 0 9 2017 Unofficial Document

2474099

Nora Dietzel, Recorder of Deeds

363-2019

CERTIFIED COPY OF ORDER

STATE OF MISSOURI

August Session of the July Adjourned

Term. 2019

County of Boone

ea.

In the County Commission of said county, on the

29th

day of

August

20 19

the following, among other proceedings, were had, viz:

Now on this day, the County Commission of the County of Boone does hereby authorize the Presiding Commissioner to sign the attached Finding of Public Nuisance and Order for Abatement of a public nuisance located at 6481 S West Way, parcel #20-216-10-01-061.00 01.

Done this 29th day of August 2019.

ATTEST:

Brianna L. Lennon

Clerk of the County Commission

Daniel K. Atwill
Presiding Commissioner

Fred J. Parry

District I Commissioner

Janet M. Thompson

District II Commissioner

BEFORE THE COUNTY COMMISSION OF BOONE COUNTY, MISSOURI

In Re: Nuisance Abatement)	August Session
6481 S. West Way)	July Adjourned
Columbia, MO)	Term 2019
)	Commission Order No. 363-2619

FINDING OF PUBLIC NUISANCE AND ORDER FOR ABATEMENT

NOW on this 29th day of August 2019, the County Commission of Boone County, Missouri met in regular session and entered the following findings of fact, conclusions of law and order for abatement of nuisance:

Findings of Fact and Conclusions of Law

The County Commission finds as fact and concludes as a matter of law the following:

- 1. The Boone County Code of Health Regulations (the "Code") are officially noticed and are made a part of the record in this proceeding.
- 2. The City of Columbia/Boone County Health Department administrative record is made a part of the record in this proceeding and incorporated herein by reference. In addition, any live testimony of the official(s) of the department and other interested persons are made a part of the record in this proceeding.
- 3. A public nuisance exists described as follows: growth of weeds in excess of twelve inches high on the premises.
- 4. The location of the public nuisance is as follows: 6481 S. West Way, Gateway South Subdivision, Plat 4, Lot 56, a/k/a parcel# 20-216-10-01-061.00 01, Section 10, Township 47, Range 13 as shown in deed book 2286 page 0195, Boone County.
- 5. The specific violation of the Code is: growth of weeds in excess of twelve inches high in violation of section 6.7 of the Code.
- 6. The Health Director's designated Health Official made the above determination of the existence of the public nuisance at the above location. Notice of that determination and the requirement for abatement was given in accordance with section 6.10.1 of the Code on the 23rd day of July to the property owner.
- 7. The above described public nuisance was not abated. As required by section 6.10.2 of the Code, the property owner was given notice of the hearing conducted this date before the Boone County Commission for an order to abate the above nuisance at government expense with the cost and expense thereof to be charged against the above described property as a special tax bill and added to the real estate taxes for said property for the current year.
- 8. No credible evidence has been presented at the hearing to demonstrate that no public nuisance exists or that abatement has been performed or is unnecessary; accordingly, in accordance with section 6.10.2 of the Code and section 67.402, RSMo, the County Commission finds and determines from the credible evidence presented that a public nuisance exists at the above location which requires abatement and that the parties

responsible for abating such nuisance have failed to do so as required by the Health Director or Official's original order referred to above.

Order For Abatement Chargeable As a Special Assessment To The Property

Based upon the foregoing, the County Commission hereby orders abatement of the above described public nuisance at public expense and the Health Director is hereby authorized and directed to carry out this order.

It is further ordered and directed that the Health Director submit a bill for the cost and expense of abatement to the County Clerk for attachment to this order and that the County Clerk submit a certified copy of this order and such bill to the County Collector for inclusion as a special assessment on the real property tax bill for the above described property for the current year in accordance with section 67.402, RSMo.

WITNESS the signature of the presiding commissioner on behalf Boone County Commission on the day and year first above written.

Boone County, Missouri

By Boone County Commission


siding Commissioner

ATTEST:

Boone County Clerk

Photographs taken 8/8/19 @ ~ 3:15 pm 6481 S. West Way





Ted D. Worstell and Susan A. Worstell 6481 S. West Way Health Department nuisance notice - timeline

6/24/19:	citizen complaint received
6/27/19:	initial inspection conducted
6/28/19:	notice of violation notice sent to owner, return receipt requested – notice never claimed
7/23/19:	owner notice posted in local newspaper
8/8/19:	reinspection conducted – violation not abated - photographs taken at ~ 3:15 pm
8/13/19:	hearing notice sent





HEARING NOTICE

Ted D. Worstell and Susan A. Worstell 6481 Southwest Way Columbia, MO 65203

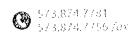
An inspection of the property you own located at 6481 S. West Way (parcel # 20-216-10-01-061.00 01) was conducted on June 27, 2019 and revealed growth of weeds in excess of twelve inches high on the premises. This condition was declared to be a nuisance and a violation of Boone County Public Nuisance Ordinance Section 6.7.

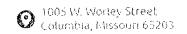
You are herewith notified that the a hearing will be held before the County Commission on Thursday, August 29, 2019 at 1:30 p.m. in the County Commission Chambers at the Boone County Government Center, 801 E. Walnut Street, Columbia, Missouri. The purpose of this hearing will be to determine whether a violation exists. If the County Commission determines that a violation exists, it will order the violation to be abated.

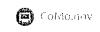
If the nuisance is not removed as ordered, any property contributing to the nuisance is deemed forfeited, and the County Commission may have the nuisance seized, removed, and abated. All costs of seizure, removal, and abatement, plus administrative fees, will be assessed against the property in a tax bill. If the above nuisance condition has been corrected prior to the hearing, you do not have to appear for the hearing.

The purpose of these ordinances is to create and maintain a cleaner, healthier community. If you have any questions, please do not hesitate to contact our office. If you are not the owner or the person responsible for the care of this property, please call our office at the number listed at the bottom of this letter.

Sincerely,
Sincerely, (IC)
Kristine N. Vellema
Environmental Public Health Specialist
This notice deposited in the U.S. Mail, first class postage paid on the\3—_ day of
Duguest 2019 by Dra









AFFIDAVIT OF PUBLICATION

STATE OF MISSOURI) ss. County of Boone)

I, Hailee Hansen, being duly sworn according to law, state that I am one of the publishers of the Columbia Daily Tribune, a daily newspaper of general circulation in the County of Boone, State of Missouri, where located; which newspaper has been admitted to the Post Office as periodical class matter in the City of Columbia, Missouri, the city of publication; which newspaper has been published regularly and consecutively for a period of three years and has a list of bona fide subscribers, voluntarily engaged as such, who have paid or agreed to pay a stated price for a subscription for a definite period of time, and that such newspaper has complied with the provisions of Section 493.050, Revised Statutes of Missouri 2000, and Section 59.310, Revised Statutes of Missouri 2000. The affixed notice appeared in said newspaper on the following consecutive issues:

1st Insertion	July 23, 2019
2nd Insertion	
3rd Insertion	
4th Insertion	
5th Insertion	
6th Insertion	
7th Insertion	
8th Insertion	
9th Insertion	
10th Insertion	
11th Insertion	
12th Insertion	
13th Insertion	
14th Insertion	
15th Insertion	
16th Insertion	
17th Insertion	
18th Insertion	
19th Insertion	
20th Insertion:	
21st Insertion:	
22nd Insertion:	
\$65.61	15V:1 (/1 //

Printer's Fee Hailee Hansen

Subscribed & sworn to before me

day of (111), 2019

Notary Public

NOTARY SEAL S SANDRA L. ROTHER My Commission Expires September 9, 2019 Boone County Commission #15638071

NOTICE OF DECLARATION OF PUBLIC NUISANCE AND ORDER OF ABATEMENT

Ted D. Worstell and Susan A. Worstell 6481 Southwest Way Columbia, MO 65203

In accordance with section 67.402 RSMo and section 6.10, Boone County Code of Health Regulations, the undersigned gives notice to the above named persons or entities that the following described real property is hereby declared to contain the following described public nuisance which is ordered abated within 15 days of the date of this notice, and that if such abatement does not occur, then such nuisance may be ordered abated by the action of the Columbia/Boone County Department of Public Health, with the cost thereof to be the subject of a special tax bill against the property subject to abatement.

Property Description: Gateway South Subdivision, Plat 4, Lot 56 a/k/a 6481 S. West Way as shown by deed book 2286 page 0195

Type of Nuisance: growth of weeds in excess of twelve inches high

The above named persons are further notified that if they fail to abate such nuisance within the time specified in this notice, or fail to appeal this declaration of public nuisance and order of abatement within the time permitted for abatement specified in this notice, then a public hearing shall be conducted before the Boone County Commission, Commission Chambers, 801 E. Walnut, Columbia MO 65201, at a time and date determined by the Commission, and the County Commission will make findings of fact, conclusions of law and a final decision concerning the public nuisance and order of abatement set forth herein. For information concerning these proceedings, contact the Columbia/Boone Department of Public Health, 1005 W. Worley Street, Columbia, MO 65203.

Date of Declaration, Order and Publication: July 17, 2019

Stephanie Browning, Director, Columbia/Boone County Department of Public Health

INSERTION DATE: July 23, 2019



Kristine Vellema < kris.vellema@como.gov>

Fwd: 6481 Southwest Way

1 message

Kala Tomka < Michala. Wekenborg@como.gov>

Mon, Jun 24, 2019 at 10:18 AM

To: Kristine Vellema <kris.vellema@como.gov>, Garth Baker <garth.baker@como.gov>

Either of you have a notice on this?

----- Forwarded message -----

From: Donna Rivers < Donna. Rivers@como.gov>

Date: Mon, Jun 24, 2019 at 10:00 AM

Subject: 6481 Southwest Way

To: Kala Wekenborg-Tomka < Michala. Wekenborg@como.gov>

Robert Lock (573-823-0293) came by the office to update, he stated the property owner, at 6481 Southwest Way, had mowed the front yard, and cleared some debris from the backyard, but had not mowed the back yard. He said there is now plastic over the front and back roof, and it is an eyesore as well.

Robert stated we have his permission to come onto his property, 6461 Southwest Way, to look at the back yard of 6481 Southwest

Way.

Robert would like a return call advising of the status of this situation.

Thanks!

Donna Rivers Senior Administrative Support Assistant **Environmental Health** Columbia/Boone County Department of Public Health and Human Services 1005 W Worley, Columbia MO 65203 573-874-7346

Kala W. Tomka, MHA Environmental Public Health Supervisor Columbia/Boone County Public Health and Human Services 573.874.7346 www.gocolumbiamo.com

My e-mail address has changed to: michala.wekenborg@como.gov Thank you!

CONFIDENTIALITY STATEMENT

This email is from the Columbia/Boone County Department of Public Health and Human Services. It contains confidential or privileged information that may be protected from disclosure by law, Unauthorized disclosure, review, copying, distribution, or use of this message or its contents by anyone other than the intended recipient is prohibited. If you are not the intended recipient, please immediately destroy this message and notify the sender at the following email address: michala.wekenborg@como.gov or by calling 5738747346,

Tom Schauwecker Assessor

Parcel 20-216-10-01-061.00 01

Property Location 6481 S WEST WAY

City

Road COMMON ROAD DISTRICT (CO)

School COLUMBIA (C1)

Library COL BC LIBRARY (L4)

BOONE COUNTY (F1)

Owner

WORSTELL TED D JR & SUSAN A

Subdivision Plat Book/Page 0010 0190

Address

6481 SOUTHWEST WAY

Section/Township/Range 10 47 13

Care Of

City, State, Zip COLUMBIA, MO 65203

Legal Description

GATEWAY SOUTH PLAT 4

LOT 56

Lot Size

 74.93×105.00

Irregular Shape

Deeded Acreage

.00

Calculated Acreage

.00

Deed Book/Page

2286 0195 1687 0781

CURRENT APPRAISED

CURRENT ASSESSED

Type

Total

Type

RESIDENTIAL

93,420

RESIDENTIAL

Totals

93,420

Totals

17,749 17,749

RESIDENCE DESCRIPTION

Year Built 1975 (ESTIMATE)

Use SINGLE FAMILY (101)

Basement FULL (4)

Attic NONE (1)

Bedrooms 3

Main Area 1,052

Full Bath 2

Finished Basement Area 600

Half Bath 0

Total Rooms 6

Total Square Feet 1,652

Boone County Assessor

801 E. Walnut St., Rm 143 Columbia, MO 65201-7733 assessor@boonecountymo.org

(573) 886-4251

(573) 886-4254

Unofficial

Recorded in Boone County, Missouri Date and Time 07/18/2003 at 03:05:42 PM Instrument # 2003029385 Book:02286 Page.0195

First Grantor BASNETT, RICHARD J First Grantee WORSTELL, TED D JR

Instrument Type WD Recording Fee \$26.00

Bettle Johnson, Recorder of Deeds

(Space above reserved for Recorder of Deeds Certification)

GENERAL WARRANTY DEED

This Deed, made and entered into this 1 Richard J. Basnett, a single person

20 03, by and between

Grantor(s),

of the County of

Boone

. State of Missouri party of the first part, and

Ted D. Worstell, Jr. and Susan A. Worstell, husband and wife

Grantee(s),

Grantee'(s) address: 6481 Southwest Way

Columbia, MO 65203

of the County of

Boone

, State of Missouri party of the second part.

WITNESSETH, that the said party or parties of the first part, for and in consideration of the sum of One Dollar (\$1 00) and other valuable considerations paid by the said party or parties of the second part, the receipt of which is hereby acknowledged, does or do by these presents GRANT, BARGAIN AND SELL, CONVEY AND CONFIRM unto the said party or parties of the second part, the following described Real Estate, situated in the County of and the State of Missouri, to-wit Boone

Lot Fifty-six (56) of GATEWAY SOUTH PLAT NUMBER FOUR (4) as shown by Plat of said subdivision recorded in Plat Book 10, Page 190, Records of Boone County, Missouri

Unofficial Document

196

Subject to building lines, conditions, restrictions, easements and zoning regulations of record if any.

TO HAVE AND TO HOLD the same, together with all rights and appurtenances to the same belonging, unto the said party or parties of the second part, and to the heirs and assigns of such party or parties forever

The said party or parties of the first part hereby covenanting that the said party of parties and the heirs, executors and administrators of such party or parties, shall and will WARRANT AND DEFEND the title to the premises unto the said party or parties of the second part, and to the heirs and assigns of such party or parties forever against the lawful claims of all persons whomsoever, excepting, however, the general taxes for the calendar year 2003 and thereafter, and special taxes becoming a lien after the date of this deed

IN WITNESS WHEREOF, the said party or parties of the first part has or have hereunto set their hand or hands the day and year above written

to me known to be the person or persons described in and who executed the same as $\frac{1}{1}$ free act and deed

IN TESTIMONY WHEREOF, I have hereunto set my hand and affixed my official seal the day and year first above written.

Notary Public

MAUREEN A. DALTON
NOTARY PUBLIC - NOTARY SEAL
STATE OF MISSOURI
COUNTY OF BOONE

MY COMMISSION EXPIRES: OCT 07, 200 6

My Commission Expires:

Nora Dietzel, Recorder of Deeds

CERTIFIED COPY OF ORDER

364-2019

STATE OF MISSOURI

August Session of the July Adjourned

Term. 2019

County of Boone

ea.

In the County Commission of said county, on the

29th

day of

August

20 19

the following, among other proceedings, were had, viz:

Now on this day, the County Commission of the County of Boone does hereby authorize the Presiding Commissioner to sign the attached Finding of Public Nuisance and Order for Abatement of a public nuisance located at 6465 E Mexico Gravel Road, parcel #12-903-35-00-005.00 01.

Done this 29th day of August 2019.

ATTEST:

Brianna L. Lennon

Clerk of the County Commission

Presiding Commissioner

Fred J. Parry

District LCommissioner

Janet M. Thompson

District II Commissioner

BEFORE THE COUNTY COMMISSION OF BOONE COUNTY, MISSOURI

In Re: Nuisance Abatement)	August Session
6465 E MEXICO GRAVEL RD)	July Adjourned
Columbia, MO 65202)	Term 2019
,)	Commission Order No. <u>364</u> -2019

FINDING OF PUBLIC NUISANCE AND ORDER FOR ABATEMENT

NOW on this 29th day of August 2019, the County Commission of Boone County, Missouri met in regular session and entered the following findings of fact, conclusions of law and order for abatement of nuisance:

Findings of Fact and Conclusions of Law

The County Commission finds as fact and concludes as a matter of law the following:

- 1. The Boone County Code of Health Regulations (the "Code") are officially noticed and are made a part of the record in this proceeding.
- 2. The City of Columbia/Boone County Health Department administrative record is made a part of the record in this proceeding and incorporated herein by reference. In addition, any live testimony of the official(s) of the department and other interested persons are made a part of the record in this proceeding.
- 3. A public nuisance exists described as follows: A derelict/unlicensed/junk-filled/dismantled/inoperable Silver Volkswagen, Green Volkswagen, Silver Pickup, White four door car, 2 Brown/Black four door Mercedes Benz cars, and a White flatbed pickup on the premises.
- 4. The location of the public nuisance is as follows: 6465 E MEXICO GRAVEL RD, Columbia, MO, a/k/a parcel# 12-903-35-00-005.00 01, Survey recorded in Book 347, page 571, Section 35, Township 49, Range 12 as shown by deed book 3120 page 0115, Boone County.
- 5. The specific violation of the Code is derelict/unlicensed/junk-filled/dismantled/inoperable vehicles in violation of section 6.9 of the Code.
- The Health Director's designated Health Official made the above determination of the existence of the public nuisance at the above location. Notice of that determination and the requirement for abatement was given in accordance with section 6.10.1 of the Code on the 3rd day of May 2019, to the property owner.
- 7. The above described public nuisance was not abated. As required by section 6.10.2 of the Code, the property owner was given notice of the hearing conducted this date before the Boone County Commission for an order to abate the above nuisance at government expense with the cost and expense thereof to be charged against the above described property as a special tax bill and added to the real estate taxes for said property for the current year.

8. No credible evidence has been presented at the hearing to demonstrate that no public nuisance exists or that abatement has been performed or is unnecessary; accordingly, in accordance with section 6.10.2 of the Code and section 67.402, RSMo, the County Commission finds and determines from the credible evidence presented that a public nuisance exists at the above location which requires abatement and that the parties responsible for abating such nuisance have failed to do so as required by the Health Director or Official's original order referred to above.

Order For Abatement Chargeable As a Special Assessment To The Property

Based upon the foregoing, the County Commission hereby orders abatement of the above described public nuisance at public expense and the Health Director is hereby authorized and directed to carry out this order.

It is further ordered and directed that the Health Director submit a bill for the cost and expense of abatement to the County Clerk for attachment to this order and that the County Clerk submit a certified copy of this order and such bill to the County Collector for inclusion as a special assessment on the real property tax bill for the above described property for the current year in accordance with section 67.402, RSMo.

WITNESS the signature of the presiding commissioner on behalf Boone County Commission on the day and year first above written.

Boone County, Missouri

By Boone County Commission

Presiding Commissioner

ATTEST:

Boone County Clerk

Alex E Palmer Living Trust

6465 Mexico Gravel Rd


Health Department nuisance notice – timeline

4/1/19:	: Citizen complaint received
4/1/19:	: Initial inspection conducted – photographs taken at ~ 10:40 a.m.
4/1/19:	: Notice of violation sent to owner, return receipt requested
5/3/19:	: Notice of violation posted in local newspaper
8/16/19	9: Hearing notice sent
8/27/19	9: Reinspection conducted – violation not abated – photographs taken at ~ 3:45 p.m.

Photographs taken 4/1/19 @ ~ 10:40 a.m.

6465 Mexico Gravel Rd

A derelict/unlicensed/junk-filled/dismantled/inoperable Silver Volkswagen, Green Volkswagen, Silver Pickup, White four door car, 2 Brown/Black four door Mercedes Benz cars, and a White flatbed pickup









Photographs taken 8/27/19 @ ~ 3:45 p.m.

6465 Mexico Gravel Rd

A derelict/unlicensed/junk-filled/dismantled/inoperable Silver Volkswagen, Green Volkswagen, Silver Pickup, White four door car, 2 Brown/Black four door Mercedes Benz cars, and a White flatbed pickup

















HEARING NOTICE

PALMER ALEX E LIVING TRUST 6465 MEXICO GRAVEL RD COLUMBIA, MO 65202-6923

An inspection of the property you own located at 6465 E Mexico Gravel Road (parcel # 12-903-35-00-005.00 01) was conducted on August 14, 2019 and revealed a derelict/unlicensed/junkfilled/dismantled/inoperable Silver Volkswagen, Green Volkswagen, Silver Pickup, White four door car, 2 Brown/Black four door Mercedes Benz cars, and a white flatbed pickup on the premises. This condition was declared to be a nuisance and a violation of Boone County Public Nuisance Ordinance Section 6.9.

You are herewith notified that the a hearing will be held before the County Commission on August 29, 2019 at 1:30 p.m. in the County Commission Chambers at the Boone County Government Center, 801 E. Walnut Street, Columbia, Missouri. The purpose of this hearing will be to determine whether a violation exists. If the County Commission determines that a violation exists, it will order the violation to be abated.

If the nuisance is not removed as ordered, any property contributing to the nuisance is deemed forfeited, and the County Commission may have the nuisance seized, removed, and abated. All costs of seizure, removal, and abatement, plus administrative fees, will be assessed against the property in a tax bill. If the above nuisance condition has been corrected prior to the hearing, you do not have to appear for the hearing.

The purpose of these ordinances is to create and maintain a cleaner, healthier community. If you have any questions, please do not hesitate to contact our office. If you are not the owner or the person responsible for the care of this property, please call our office at the number listed at the bottom of this letter.

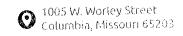
Sincerely

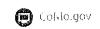
Garth Baker

Environmental Public Health Specialist

This notice deposited in the U.S. Mail, first class postage paid on the _____ day of August 2019 by









AFFIDAVIT OF PUBLICATION

STATE OF MISSOURI) ss. County of Boone)

I, Daniel Stroesser, being duly sworn according to law, state that I am one of the publishers of the Columbia Daily Tribune, a daily newspaper of general circulation in the County of Boone, State of Missouri, where located; which newspaper has been admitted to the Post Office as periodical class matter in the City of Columbia, Missouri, the city of publication; which newspaper has been published regularly and consecutively for a period of three years and has a list of bona fide subscribers, voluntarily engaged as such, who have paid or agreed to pay a stated price for a subscription for a definite period of time, and that such newspaper has complied with the provisions of Section 493.050, Revised Statutes of Missouri 2000, and Section 59.310, Revised Statutes of Missouri 2000. The affixed notice appeared in said newspaper on the following consecutive issues:

One wing conscentive isse	
1st Insertion	May 3, 2019
2nd Insertion	
3rd Insertion	
4th Insertion	
5th Insertion	
6th Insertion	
7th Insertion	
8th Insertion	
9th Insertion	
10th Insertion	the state of the s
11th Insertion	
12th Insertion	
13th Insertion	
14th Insertion	
15th Insertion	
16th Insertion	
17th Insertion	
18th Insertion	
19th Insertion	
20th Insertion:	
21st Insertion:	
22nd Insertion:	<u> </u>
\$66.52	By: Jak Star
	January Marie Company of the Company
Printer's Fee	Daniel Stroesser

NOTICE OF DECLARATION OF

PUBLIC NUISANCE

AND ORDER OF ABATEMENT

ALEX E PALMER 6465 MEXICO GRAVEL ROAD COLUMBIA, MO 65202

In accordance with section 67.402 RSMo and section 6.10, Boone County Code of Health Regulations, the undersigned gives notice to the above named persons or entities that the following described real property is hereby declared to contain the following described public nuisance which is ordered abated within 15 days of the date of this notice, and that if such abatement does not occur, then such nuisance may be ordered abated by the action of the Columbia/Boone County Department of Public Health, with the cost thereof to be the subject of a special tax bill against the property subject to abatement.

Property Description: 6465 Mexico Gravel Road as shown by deed book 3120 page 0115

Type of Nuisance: Derelict/unlicensed/junk-filled/dismantled/inoperable silver Volkswagen, green, Volkswagen, silver pickup, white four-door car, 2 brown/black four door Mercedes Benz cars, and a white flatbed pickup on the premises.



Subscribed & sworn to before

SANDRA L. ROTHER My Commission Expires Reptember 9, 2019 Boone County Commission #15638071

Notary Public

2019

The above named persons are further notified that if they fail to abate such nuisance within the time specified in this notice, or fail to appeal this declaration of public nuisance and order of abatement within the time permitted for abatement specified in this notice, then a public hearing shall be conducted before the Boone County Commission, Commission Chambers, 801 E. Walnut, Columbia MO 65201, at a time and date determined by the Commission, and the County Commission will make findings of fact, conclusions of law and final decision concerning the public nuisance and order of abatement set forth herein. For information concerning these proceedings, contact the Columbia/Boone Department of Public Health, 1005 W. Worley Street, Columbia, MO 65203.

Date of Declaration, Order and Publication: May 3, 2019

Stephanie Browning, Director,

Columbia/Boone County

Department of Public Health INSERTION DATE: May 3, 2019

ENVIRONMENTAL HEATH 1005 W. Worley Street

P.O. Box 6015 Columbia, Missouri 65205-6015



7016 0910 0001 2245 8206

HAZARD AND/OR NUISANCE AN


PALMER ALEX E LIVING TRUST 6465 MEXICO GRAVEL RD COLUMBIA, MO 65202-6923

NIXIE

0004/24/19

TO SENDER AIMED TO FORWARD

7016 0910 0001 2245 8206







NOTIFICATION OF DETERMINATION OF PUBLIC HEALTH HAZARD AND/OR NUISANCE AND ORDER FOR ABATEMENT

PALMER ALEX E LIVING TRUST 6465 MEXICO GRAVEL RD COLUMBIA, MO 65202-6923

An inspection of the property you own located at 6465 E MEXICO GRAVEL RD (parcel #12-903-35-00-005.00 01) was conducted on April 1, 2019 and revealed a derelict/unlicensed/junkfilled/dismantled/inoperable Silver Volkswagen, Green Volkswagen, Silver Pickup, White four door car, 2 Brown/Black four door Mercedes Benz cars, and a White flatbed pickup on the premises.

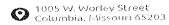
This condition is hereby declared to be a nuisance. You are herewith notified that you must begin correcting this condition within 7 days of receipt of this notice and order and that if the above nuisance condition has not been fully corrected within 15 days after the receipt of this notice, an additional enforcement action will result for violation of Boone County Public Nuisance Ordinance Section 6.9. In order to correct this violation, the vehicle must be legally licensed, repaired, removed from the premises, stored in a garage or similar enclosure, or enclosed within a locked, fenced area that is not clearly visible from adjacent property within 15 days after the receipt of this notice. A reinspection will be conducted at the end of the 15-day period. If the above nuisance condition has not been corrected by that time, a hearing before the Boone County Commission will be called to determine whether a violation exists. If the County Commission determines that a violation exists and the nuisance is not abated as ordered under this notice, any property contributing to the nuisance is deemed forfeited, and the County Commission may have the nuisance seized, removed, and abated with the cost of such seizure, removal and abatement, plus administrative fees, charged against the property in a tax bill. In addition, a complaint may be filed against you in Circuit Court. If the above nuisance condition has been corrected within the 15-day period, no further action is necessary.

The purpose of these ordinances is to create and maintain a cleaner, healthier community. If you have any questions, please do not hesitate to contact our office. If you are not the owner or the person responsible for the care of this property, please call our office at the number listed at the bottom of this letter. Your cooperation is greatly appreciated.

Sincerely, Garth Baker Environmental Public Health Specialist

This notice deposited in the U.S. Mail certified, return receipt requested on the \(\sum_{\text{---}}^{\sum_{\text{---}}} \) day of April, 2019 by DU?











Garth Baker <garth.baker@como.gov>

Fwd: County Nuisance

1 message

Kala Tomka < Michala. Wekenborg@como.gov> To: Garth Baker <garth.baker@como.gov>

Mon, Apr 1, 2019 at 10:12 AM

Same area of town as NE Park Lane - can you check on these when you go out? Thanks

----- Forwarded message ------

From: Donna Rivers < Donna. Rivers@como.gov>

Date: Mon, Apr 1, 2019 at 10:07 AM

Subject: County Nuisance

To: Kala Wekenborg-Tomka < Michala, Wekenborg@como.gov>

Matthew Blackwood (816-520-0857) called to lodge a nuisance complaint on the following properties. He stated he is getting ready to list his property, and these situations need to be taken care of.

last wind storm blew big canopy to front yard, and it is still there Not Yoush Sunk

6520 E Mexico Gravel Rd

2 cars (flat tires)

31 N Manchester Drive
t wind storm blew big canopy to front yard, and it is still there

20 E Mexico Gravel Rd
ars (flat tires)

Canch and 2 fires near dumps for

35 E Mexico Gravel Rd
of junk cars
Silver Volkswagea, Green Volkswagen, White Hoor Car, 2 Brown Black Hoor
onna Rivers
evironmental Health

And a White flatbed pickup

6465 E Mexico Gravel Rd

ton of junk cars

Donna Rivers

Environmental Health

Senior Administrative Support Assistant

Kala W. Tomka, MHA Environmental Public Health Supervisor Columbia/Boone County Public Health and Human Services 573.874.7346 www.gocolumbiamo.com

My e-mail address has changed to: michala.wekenborg@como.gov Thank you!

CONFIDENTIALITY STATEMENT

This email is from the Columbia/Boone County Department of Public Health and Human Services. It contains confidential or privileged information that may be protected from disclosure by law. Unauthorized disclosure, review, copying, distribution, or use of this message or its contents by anyone other than the intended recipient is prohibited. If you are not the intended recipient, please immediately destroy this message and notify the sender at the following email address: michala.wekenborg@como.gov or by calling 5738747346.

Boone County, **Misspuri**

Recorded in Boone County, Missouri

Date and Time 04/06/2007 at 11:30:31 AM

Unofficial Document

ment # **2007008073** Book **3120** Pa

Grantee PALMER, ALEX E SR TRUSTEE

Instrument Type QTCL Recording Fee \$27.00 S No of Pages 2

Bettle Johnson, Recorder of Deeds

MISSOURI QUITCLAIM DEED

THIS INDENTURE, effective as of the 2nd day of April, 2007, by and between Alex E. Palmer and Judith B. Palmer, husband and wife, Grantor, party of the first part, and Alex E. Palmer, Sr., Pamela Beth Kroeger and Alex E. Palmer as Trustees of the Alex E. Palmer Living Trust, dated April 2, 2007, Grantee, having a mailing address at 6465 East Mexico Gravel Road, Columbia, Missouri 65202, party of the second part.

WITNESSETH, that the parties of the first part, in consideration of the sum of TEN AND NO/100 DOLLARS (\$10.00), and other good and valuable consideration paid by the party of the second part, the receipt and sufficiency of which is hereby acknowledged, does by these presents REMISE, RELEASE, and FOREVER QUIT CLAIM unto the party of the second part, the following described lots, tracts, or parcels of land lying, being, and situated in the County of Boone, and State of Missouri to-wit:

A tract of land located in the East Half (E ½) of the Northwest Quarter (NW ½) of Section Thirty-Five (35), Township Forty-Nine (49) North, Range Twelve (12) West, and the Southwest corner of a survey recorded in Book 277, Page 127, more particularly described as follows: Starting at the Southwest corner of a survey recorded in Book 277, Page 127, said corner being shown by said survey as being S 89 degrees 22' W, 2107.6 feet S 0 degrees 07'W, 1009.2 feet, S 89 degrees W, 199.2 feet and S 0 degrees 54' E, 1665.9 feet from a stone being 1353.6 feet East of the Northwest corner of the Northeast Quarter (NE ¼) of Section 35, Township 49, Range 12: thence from the starting point, S 89 degrees 56' E, along the South line of the above referenced survey 253.0 feet to the point of beginning. From the point of beginning N 0 degrees 42' E, 356.9 feet; thence S 89 degrees 56' E, 189.0 feet; thence S 0 degrees 42' W, 356.9 feet to the South line of the above referenced survey; thence 89 degrees 56' W, along said South line 189.0 feet to the point of beginning, as shown in survey recorded in Book 347, page 571, Records of Boone County, Missouri.

(This document, including the legal descriptions, was prepared by THE O'LOUGHLIN LAW FIRM, LLC based solely on information furnished by the parties or their agents and without title search or examination.)

Boone County, Missouri

BOOME COMMY MY APR 6 2007

TO HAVE AND TO HOLD THE SAME, with all the rights, immunities, privileges, and appurtenances thereto belonging, unto the party of the first part nor said party's heirs or assigns, nor any other person or persons, for whom or in whose name or behalf, will hereinafter claim or demand any right or title to the described premises or any part thereof, but they and each of them shall, by these presents, be excluded and forever barred.

- IN WITNESS WHEREOF, The parties of the first part have caused these presents to be signed as of the day and year first above written.

By:

Alex E. Palmer, Party of the First Part

Judith R. Palmer Party of the First Part

STATE OF MISSOURI

J JSS.

COUNTY OF BOONE

On this 2nd day of April, 2007 before me, a Notary Public in and for said state, personally appeared Alex E. Palmer and Judith B. Palmer, known to me to be the persons who executed the foregoing Quit Claim Deed and acknowledged to me that they executed the same for the purposes therein stated.

IN WITNESS WHEREOF, I have hereunto set my hand and affixed my notarial seal the day and year last above written.

BETH HIGGINS CLAMPITT
Notary Public - State of Missour
My Commission Expires January 26, 2009
Monroe County
Commission #05659041

Record and return to:

The O'Loughlin Law Firm, LLC

222 North Williams

P.O. Box 486

Moberly, Missouri 65270

Tom Schauwecker Assessor

Parcel 12-903-35-00-005.00 01

Property Location 6465 E MEXICO GRAVEL RD

City

Road COMMON ROAD DISTRICT (CO)

School COLUMBIA (C1)

Library COL BC LIBRARY (L4)

BOONE COUNTY (F1)

Owner

PALMER ALEX E LIVING TRUST

Subdivision Plat Book/Page

Address

6465 MEXICO GRAVEL RD

Section/Township/Range

35 49 12

Care Of

Legal Description

SUR 347-571 PT SE NW

City, State, Zip COLUMBIA, MO 65202 - 6923

Lot Size

 $00. \times 00.$

Irregular Shape

Deeded Acreage

1.55

Calculated Acreage

.00

Deed Book/Page

3120 0115 1627 0328 1627 0327 1224 0387

CURRENT APPRAISED

Totals

CURRENT ASSESSED

Totals

RESIDENCE DESCRIPTION

Type

Total

Type

Total

Year Built 1945 (ESTIMATE)

RESIDENTIAL

46,440 46,440 RESIDENTIAL

8,823 8,823 Use SINGLE FAMILY (101)

Bedrooms 2

Attic NONE (1)

Full Bath 1

Basement NONE (1)

Main Area 2,332

Finished Basement Area 0

Half Bath 0

Total Rooms 5

Total Square Feet 2,332

Boone County Assessor

801 E. Walnut St., Rm 143 Columbia, MO 65201-7733

assessor@boonecountymo.org

Office

(573) 886-4251

Fax

(573) 886-4254

CERTIFIED COPY OF ORDER

STATE OF MISSOURI

August Session of the July Adjourned

Term. 2019

County of Boone

ea.

In the County Commission of said county, on the

29th

day of

August

20 19

the following, among other proceedings, were had, viz:

Now on this day, the County Commission of the County of Boone does hereby authorize the Presiding Commissioner to sign the attached Finding of Public Nuisance and Order for Abatement of a public nuisance located at 6121 N Wagon Trail Road, parcel #12-413-19-00-019.00 01.

Done this 29th day of August 2019.

ATTEST:

Brianna L. Lennon

Clerk of the County Commission

Daniel K. Atwill

-Presiding Commissioner

Fred J. Parry

District l'Commissioner

Janet M. Thompson

District II Commissioner

BEFORE THE COUNTY COMMISSION OF BOONE COUNTY, MISSOURI

In Re: Nuisance Abatement) August Session
6121 N WAGON TRAIL RD) July Adjourned
Columbia, MO 65202) Term 2019
•	Commission Order No. 365-2019

FINDING OF PUBLIC NUISANCE AND ORDER FOR ABATEMENT

NOW on this 29th day of August 2019, the County Commission of Boone County, Missouri met in regular session and entered the following findings of fact, conclusions of law and order for abatement of nuisance:

Findings of Fact and Conclusions of Law

The County Commission finds as fact and concludes as a matter of law the following:

- 1. The Boone County Code of Health Regulations (the "Code") are officially noticed and are made a part of the record in this proceeding.
- The City of Columbia/Boone County Health Department administrative record is made a part of the record in this proceeding and incorporated herein by reference. In addition, any live testimony of the official(s) of the department and other interested persons are made a part of the record in this proceeding.
- 3. A public nuisance exists described as follows: *rash, rubbish, garbage and broken furniture on the premises.
- 4. The location of the public nuisance is as follows: 6121 N WAGON TRAIL RD, Columbia, MO, a/k/a parcel# 12-413-19-00-019.00 01, Track 4 of a survey recorded in book 324, page 229, Section 19, Township 49, Range 12 as shown by deed book 2751 page 0076, Boone County
- 5. The specific violation of the Code is: trash, rubbish, garbage and broken furniture in violation of section 6.5 of the Code.
- The Health Director's designated Health Official made the above determination of the existence of the public nuisance at the above location. Notice of that determination and the requirement for abatement was given in accordance with section 6.10.1 of the Code on the 1st day of August 2019, to the property owner.
- 7. The above described public nuisance was not abated. As required by section 6.10.2 of the Code, the property owner was given notice of the hearing conducted this date before the Boone County Commission for an order to abate the above nuisance at government expense with the cost and expense thereof to be charged against the above described property as a special tax bill and added to the real estate taxes for said property for the current year.
- 8. No credible evidence has been presented at the hearing to demonstrate that no public nuisance exists or that abatement has been performed or is unnecessary; accordingly,

in accordance with section 6.10.2 of the Code and section 67.402, RSMo, the County Commission finds and determines from the credible evidence presented that a public nuisance exists at the above location which requires abatement and that the parties responsible for abating such nuisance have failed to do so as required by the Health Director or Official's original order referred to above.

Order For Abatement Chargeable As a Special Assessment To The Property

Based upon the foregoing, the County Commission hereby orders abatement of the above described public nuisance at public expense and the Health Director is hereby authorized and directed to carry out this order.

It is further ordered and directed that the Health Director submit a bill for the cost and expense of abatement to the County Clerk for attachment to this order and that the County Clerk submit a certified copy of this order and such bill to the County Collector for inclusion as a special assessment on the real property tax bill for the above described property for the current year in accordance with section 67.402, RSMo.

WITNESS the signature of the presiding commissioner on behalf Boone County Commission on the day and year first above written.

Boone County, Missouri

By Boone County Commission

Presiding Commissioner

ATTEST:

Boone County Clerk

Taylor Richard

6121 N Wagon Trail Rd

Health Department nuisance notice – timeline


7/17/19:	Citizen complaint received
7/17/19:	Initial inspection conducted
7/18/19:	Notice of violation sent to owner, return receipt requested
8/1/19:	Notice of violation posted in local newspaper
8/16/19:	Hearing notice sent
8/27/19:	Reinspection conducted – violation not abated – photographs taken at ~ 3:00 p.m.

Photographs taken 8/27/19 @ $^{\sim}$ 3:00 p.m.

6121 N Wagon Trail Road

Trash, rubbish and garbage









HEARING NOTICE

TAYLOR RICHARD 5750 N KIRCHER RD COLUMBIA, MO 65202-6520

An inspection of the property you own located at 6121 N Wagon Trail Road (parcel # 12-413-19-00-019.00 01) was conducted on August 14, 2019 and revealed a derelict/unlicensed/junk-filled/dismantled/inoperable red Ford Explorer and trash, rubbish and garbage on the premises. This condition was declared to be a nuisance and a violation of Boone County Public Nuisance Ordinance Section 6.5 and 6.9.

You are herewith notified that the a hearing will be held before the County Commission on August 29, 2019 at 1:30 p.m. in the County Commission Chambers at the Boone County Government Center, 801 E. Walnut Street, Columbia, Missouri. The purpose of this hearing will be to determine whether a violation exists. If the County Commission determines that a violation exists, it will order the violation to be abated.

If the nuisance is not removed as ordered, any property contributing to the nuisance is deemed forfeited, and the County Commission may have the nuisance seized, removed, and abated. All costs of seizure, removal, and abatement, plus administrative fees, will be assessed against the property in a tax bill. If the above nuisance condition has been corrected prior to the hearing, you do not have to appear for the hearing.

The purpose of these ordinances is to create and maintain a cleaner, healthier community. If you have any questions, please do not hesitate to contact our office. If you are not the owner or the person responsible for the care of this property, please call our office at the number listed at the bottom of this letter.

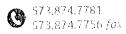
Sincerely,


Garth Baker

Environmental Public Health Specialist

This notice deposited in the U.S. Mail, first class postage paid on the \(\sum_{\text{the class}}\) day of August 2019 by

Dir









AFFIDAVIT OF PUBLICATION

STATE OF MISSOURI) ss. County of Boone)

63.79

Subscribed & sworn to before me this

I, Ellen Ferrell, being duly sworn according to law, state that I am one of the publishers of the Columbia Daily Tribune, a daily newspaper of general circulation in the County of Boone, State of Missouri, where located; which newspaper has been admitted to the Post Office as periodical class matter in the City of Columbia, Missouri, the city of publication; which newspaper has been published regularly and consecutively for a period of three years and has a list of bona fide subscribers, voluntarily engaged as such, who have paid or agreed to pay a stated price for a subscription for a definite period of time, and that such newspaper has complied with the provisions of Section 493.050, Revised Statutes of Missouri 2000, and Section 59.310, Revised Statutes of Missouri 2000. The affixed notice appeared in said newspaper on the following consecutive issues:

ring contocut.	101/01/11/1 7019
	Mugust 1, 2019
2nd Insertion	V
3rd Insertion	
4th Insertion	
5th Insertion	
6th Insertion	
7th Insertion	
8th Insertion	
9th Insertion	
10th Insertion	
11th Insertion	
12th Insertion	
13th Insertion	
14th Insertion	
15th Insertion	
16th Insertion	
17th Insertion	
18th Insertion	
19th Insertion	
20th Insertion:	
21st Insertion:	
22nd Insertion:	
	By GIDEN WALLE



SANDRA L. ROTHER My Commission Expires September 9, 2019 Boone County Commission #15638071

Ellen Ferrell

NOTICE OF DECLARATION OF

PUBLIC NUISANCE
AND ORDER OF ABATEMENT

TAYLOR RICHARD 5750 N KIRCHER RD COLUMBIA, MO 65202-6520

In accordance with section 67.402 RSMo and section 6.10, Boone County Code of Health Regulations, the undersigned gives notice to the above named persons or entities that the following described real property is hereby declared to contain the following described public nuisance which is ordered abated within 15 days of the date of this notice, and that if such abatement does not occur, then such nuisance may be ordered abated by action of the Columbia/Boone County Department of Public Health, with the cost thereof to be the subject of a special tax bill against the property subject to abatement.

Property Description: 6121 N Wagon Trail Road as shown by deed book 2751 page 0076

Type of Nuisance: A Derelict/unlicensed/junk-filled/dismantled/inoperable Red Ford Explorer and trash, rubbish and garbage on the premises.

		COMPLETE THIS SECTION ON DELIVERY
	SENDER: COMPLETE THIS SECTION	
		Agent □ Agent
	Print your name and address on the reverse so that we can return the card to you.	X / L Address
	Attach this card to the back of the mailpiece,	B. Received by (Printed Name) C. Date of Delive
	or on the front if space permits.	D. Is delivery address different from item 1? Yes
	1. Article Addressed to:	D. Is delivery address different from item 1? ☐ Yes If YES, enter delivery address below: ☐ No
	Taylor Richard	
	5750 N Kincher Rd	
	Taylor Richard 5750 N Kischer Rd Columbia, mo	
	65202-6520	3. Service Type ☐ Priority Mail Express®
		☐ Adult Signature ☐ Registered Mail™ ☐ Registered Mail™ ☐ Registered Mail Restri☐ Certified Mail® ☐ Delivery
	9590 9402 4574 8278 3239 02	☐ Certified Mall Restricted Delivery ☐ Return Receipt for Merchandise
•	2. Article Number (Transfer from service label)	☐ Collect on Delivery ☐ Signature Confirmatio ☐ sured Mail ☐ Signature Confirmatio
	7017 2680 0000 8831 5914	nsured Mail Restricted Delivery
	PS Form 3811, July 2015 PSN 7530-02-000-9053	Domestic Return Recei
		7017 2680 0000 8831 5914
		Certified Mall F Sent To Sireet and Appl Sireet and Appl Sent To Sireet and Appl Sire
·	Yair.	Por deliver of the stage of the
		Mail O. Mai
		Wall Command Tees Fee Fee Fee Fee Fee Fee Fee
	등 (
	NA 78 Y	
		Neg Change
	* F	Change Ch
		MAIL® RECEIP In wisit our website at war In was an appriate of the ass of t
	<u> </u>	

, - 65 2.6 verse for Instructions





NOTIFICATION OF DETERMINATION OF PUBLIC HEALTH HAZARD AND/OR NUISANCE AND ORDER FOR ABATEMENT

TAYLOR RICHARD 5750 N KIRCHER RD COLUMBIA, MO 65202-6520

An inspection of the property you own located at own located at 6121 N WAGON TRAIL RD (parcel # 12-413-19-00-019.00 01) was conducted on July 17, 2019 and revealed trash, rubbish and garbage on the premises.

This condition is hereby declared to be a public nuisance. You are herewith notified that you must begin correcting this condition within 7 days of receipt of this notice and order and that if the above nuisance condition has not been fully corrected within **15 days** after the receipt of this notice, an additional enforcement action will result for violation of Boone County Public Nuisance Ordinance Section 6.5. A reinspection will be conducted at the end of the 15-day period. If the above nuisance condition has not been fully corrected by that time, a hearing before the Boone County Commission will be called to determine whether a violation exists. If the County Commission determines that a violation exists and the nuisance has not been removed as ordered under this notice, any property contributing to the nuisance is deemed forfeited, and the County Commission may have the nuisance seized, removed, and abated with the cost of such seizure, removal and abatement, plus administrative fees, charged against the property in a special tax bill. In addition, a complaint may be filed against you in Circuit Court. If the above nuisance condition has been corrected within the **15-day period**, no further action is necessary.

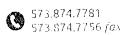
The purpose of these ordinances is to create and maintain a cleaner, healthier community. If you have any questions, please do not hesitate to contact our office. If you are not the owner or the person responsible for the care of this property, please call our office at the number listed at the bottom of this letter. Your cooperation is greatly appreciated.

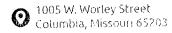
Sincerely,

Garth Baker

Environmental Public Health Specialist

This notice deposited in the U.S. Mail certified, return receipt requested on the 18th day of July 2019 by 2012.









Recorded in Boone County, Missouri

One of the part of the 96/21/2005 at 01:34:05 PM

Instrument # 2005017168 Book 2751 Page 76

Grantor TAYLOR, JENNIFER ANN
Grantee TAYLOR, RICHARD FRENCH JR

Instrument Type QTCL Recording Fee \$36.00 S No of Pages 5

Bettie Johnson, Recorder of Deeds

QUIT-CLAIM DEED

WITNESSETH, That the said party of the First Part in consideration of the sum of ten dollars and other valuable considerations paid by the said party of the Second Part, receipt of which is hereby acknowledged, does by these presents, Remise, Release and forever Quit Claim, unto the said party of the Second Part, the following described real estate lying, being and situate in the County of Bone and State of Missouri, to-wit:

PARCEL NO. 1: TRACT NUMBER FOUR (#4) OF A SURVEY RECORDED IN BOOK 324, PAGE 229, BEING LOCATED IN TRACT NUMBER TWO (#2) OF A COUNTY SURVEY #7614, RECORDS OF BOONE COUNTY, MISSOURI, AND BEING LOCATED IN THE NORTHWEST QUARTER (NW 1/4) OF SECTION NINETEEN (19), TOWNSHIP FORTY-NINE NORTH (49N), RANGE TWELVE WEST (12W), IN BOONE COUNTY, MISSOURI.

A PART OF TRACT NUMBER TWO (#2) OF SURVEY #7614 RECORDED IN PLAT BOOK FOUR, PAGE 6, OF THE SURVEY RECORDS OF BOONE COUNTY, MISSOURI, BEING A PART OF THE NORTHWEST QUARTER (NW 1/4) OF SECTION NINETEEN (19), TOWNSHIP FORTY-NINE NORTH (49N), RANGE TWELVE WEST (12W), BOONE COUNTY, MISSOURI, DESCRIBED AS FOLLOWS, TO-WIT: COMMENCING AT THE SOUTHEAST CORNER OF SAID TRACT #2; THENCE WEST ALONG THE SOUTH LINE OF SAID TRACT #2 A DISTANCE OF APPROXIMATELY 256 FEET TO THE EAST RIGHT OF WAY LINE OF THE NEW U.S. HIGH WAY #63 (THE SAME BEING SHOWN ON THE SURVEY MADE BY D.E. HILL ON MARCH 15, 1963, RECORDED IN BOOK 324, PAGE 229, BOONE COUNTY, MISSOURI RECORDS); THENCE NORTH A DISTANCE OF 15 FEET TO THE NORTH LINE OF THE EASEMENT FOR THE RIGHT OF WAY FOR DRIVEWAY SHOWN IN THE DEED RECORDED IN BOOK 291, PAGE 149, BOONE COUNTY, MISSOURI RECORDS, AS THE POINT AND CORNER OF BEGINNING; THENCE EAST ALONG THE NORTH LINE OF SAID EASEMENT TO A POINT 180 FEET

Boone County, Missouri

BOONE COUNTY MO JUN 2 1 2005

WEST OF THE SOUTHERST CORNER OF TRACT #2 OF SAID SURVEY #7614; THENCE NORTH ALGAT THE GOT INSAID RIGHT OF WAY EASEMENT A DISTANCE OF 15 FEET, MORE IR LESS, TO THE SOUTH LINE OF TRACT #4 OF THE SURVEY RECORDED IN SAID BOOK 324 AT PAGE 229; THENCE SOUTH 84 DEGREES 15 'WEST ALONG THE SOUTH LINE OF SAID TRACT #4 A DISTANCE OF APPROXIMATELY 45.2 FEET TO THE SOUTHWEST CORNER OF SAID TRACT #4; THENCE NORTH ALONG THE WEST LINE OF SAID TRACT #4 A DISTANCE OF 157.5 FEET TO THE NORTHWEST CORNER OF SAID TRACT #4; THENCE WEST 31.5 FEET MORE OR LESS, TO THE EAST RIGHT OF WAY LINE OF SAID NEW U.S. HIGHWAY \$63; THENCE SOUTH ALONG THE EAST LINE OF SAID NEW U.S. HIGHWAY #63 TOA POINT 15 FEET NORTH OF THE SOUTH LINE OF SAID TRACT #2 OF SURVEY #7614 (SAID POINT BEING THE NORTH LINE OF SAID EASEMENT FOR RIGHT OF WAY FOR DRIVEWAY), THE POINT AND CORNER OF BEGINNING.

ALSO; ALL RIGHT, TITLE, AND INTEREST IN AND TOA TRACT SHOWN ON THE SURVEY MADE BY D.E. HILL, LRS DATED MARCH 21, 1963, WHICH IS RECORDED IN BOOK 324, PAGE 226 OF THE BOONE COUNTY, MISSOURI RECORDER'S DEED'S AS "ROAD", SAID TRACT HAVING THEREAFTER BEEN REFERRED TO AND IDENTIFIED IN THE DEED DATED SEPTEMBER 1, 1965, WHICH IS RECORDED IN BOOK 351 AT PAGE 79 OF THE BOONE COUNTY RECORDER'S RECORDS AND THEREAFTER AS AN "EASEMENT OF THE RIGHT OF WAY FOR THE DRIVEWAY" WHICH SAID SO CALLED EASEMENT FOR DRIVEWAY LIES SOUTH OF ALL OF THE LOTS SHOWN IN THE ABOVE DESCRIBED SURVEY.

PARCEL NO. 2: PART OF THE SOUTHWEST QUARTER (SW1/4) OF THE SOUTHEAST QUARTER (SE1/4) OF SECTION THREE (3), TOWNSHIP 48 (48) NORTH, RANGE TWELVE (12) WEST, MORE PARTICULARLY DESCRIBED AS FOLLOWS: FROM THE QUARTER (1/4) CORNER OF THE SOUTH SIDE OF SAID SECTION THREE (3); THENCE EAST ALONG THE SOUTH SECTION LINE 447.4 FEET TO THE POINT OF BEGINNING OF THIS DESCRIPTION; THENCE CONTINUING EAST ALONG THE SECTION LINE 110 FEETL THENCE 0 DEGREES 12'E, 300 FEET; THENCE WEST PARALLEL WITH THE SOUTH SECTION LINE 110 FEET; THENCE SO DEGREES 12'W, 300 FEET TO THE POINT OF BEGINNING.

Grantee's Mailing Address:

6460 Gateway Blvd.

Columbia, Missouri 65203

See Attached "Notice" as Exhibit A for further information.

TO HAVE AND TO HOLD the same with all the rights and immunities, privileges and appurtenances thereto belonging, unto the said party of the Second Part, and his or her heirs and assigns, FOREVER; so that neither the said party of the First Part, nor his or her heirs, nor any other person or persons for his or her or in his or her name or behalf, shall or will hereafter claim or demand any right or title to the aforesaid premises or any part thereof but they and every one of them shall, by these presents, be excluded and forever barred.

Boone County, Missouri BOONE COUNTY NO JUN 2 1 2005

IN WITNESS WHEREOF the said party of the First Part has hereunto set his or her hand the day and year are labore written. STATE OF MISSOURI On this /7 day of May, 2005 COUNTY OF BOONE Before me personally appeared Jennifer Ann Taylor, Grantor, to me known to be the person described in and who executed the foregoing instrument, and acknowledged that she executed the same as her free act and deed. IN TESTIMONY WHEREOF, I have hereunto set my hand and affixed my official seal, at my office in Columbia, Missouri the day and year first above written. My term expires (Seal)

Boone County, Missing Unit 4 1 2005

Unofficient Cument

IN RE:

PARCEL NO. 1: TRACT NUMBER FOUR (#4) OF A SURVEY RECORDED IN BOOK 324, PAGE 229, BEING LOCATED IN TRACT NUMBER TWO (#2) OF A COUNTY SURVEY #7614, RECORDS OF BOONE COUNTY, MISSOURI, AND BEING LOCATED IN THE NORTHWEST QUARTER (NW 1/4) OF SECTION NINETEEN (19), TOWNSHIP FORTY-NINE NORTH (49N), RANGE TWELVE WEST (12W), IN BOONE COUNTY, MISSOURI.

A PART OF TRACT NUMBER TWO (#2) OF SURVEY #7614 RECORDED IN PLAT BOOK FOUR, PAGE 6, OF THE SURVEY RECORDS OF BOONE COUNTY, MISSOURI, BEING A PART OF THE NORTHWEST QUARTER (NW 1/4) OF SECTION NINETEEN (19), TOWNSHIP FORTY-NINE NORTH (49N), RANGE TWELVE WEST (12W), BOONE COUNTY, MISSOURI, DESCRIBED AS FOLLOWS, TO-WIT: COMMENCING AT THE SOUTHEAST CORNER OF SAID TRACT #2; THENCE WEST ALONG THE SOUTH LINE OF SAID TRACT #2 A DISTANCE OF APPROXIMATELY 256 FEET TO THE EAST RIGHT OF WAY LINE OF THE NEW U.S. HIGH WAY #63 (THE SAME BEING SHOWN ON THE SURVEY MADE BY D.E. HILL ON MARCH 15, 1963, RECORDED IN BOOK 324, PAGE 229, BOONE COUNTY, MISSOURI RECORDS); THENCE NORTH A DISTANCE OF 15 FEET TO THE NORTH LINE OF THE EASEMENT FOR THE RIGHT OF WAY FOR DRIVEWAY SHOWN IN THE DEED RECORDED IN BOOK 291, PAGE 149. BOONE COUNTY, MISSOURI RECORDS, AS THE POINT AND CORNER OF BEGINNING; THENCE EAST ALONG THE NORTH LINE OF SAID EASEMENT TO A POINT 180 FEET WEST OF THE SOUTHEAST CORNER OF TRACT #2 OF SAID SURVEY #7614; THENCE NORTH ALONT THE JOG INSAID RIGHT OF WAY EASEMENT A DISTANCE OF 15 FEET, MORE IR LESS, TO THE SOUTH LINE OF TRACT #4 OF THE SURVEY RECORDED IN SAID BOOK 324 AT PAGE 229; THENCE SOUTH 84 DEGREES 15 'WEST ALONG THE SOUTH LINE OF SAID TRACT #4 A DISTANCE OF APPROXIMATELY 45.2 FEET TO THE SOUTHWEST CORNER OF SAID TRACT #4; THENCE NORTH ALONG THE WEST LINE OF SAID TRACT #4 A DISTANCE OF 157.5 FEET TO THE NORTHWEST CORNER OF SAID TRACT #4; THENCE WEST 31.5 FEET MORE OR LESS, TO THE EAST RIGHT OF WAY LINE OF SAID NEW U.S. HIGHWAY \$63; THENCE SOUTH ALONG THE EAST LINE OF SAID NEW U.S. HIGHWAY #63 TOA POINT 15 FEET NORTH OF THE SOUTH LINE OF SAID TRACT #2 OF SURVEY #7614 (SAID POINT BEING THE NORTH LINE OF SAID EASEMENT FOR RIGHT OF WAY FOR DRIVEWAY), THE POINT AND CORNER OF BEGINNING.

ALSO; ALL RIGHT, TITLE, AND INTEREST IN AND TOA TRACT SHOWN ON THE SURVEY MADE BY D.E. HILL, LRS DATED MARCH 21, 1963, WHICH IS RECORDED IN BOOK 324, PAGE 226 OF THE BOONE COUNTY, MISSOURI RECORDER'S DEED'S AS "ROAD", SAID TRACT HAVING THEREAFTER BEEN REFERRED TO AND IDENTIFIED IN THE DEED DATED SEPTEMBER 1, 1965, WHICH IS RECORDED IN BOOK 351 AT PAGE 79 OF THE BOONE COUNTY RECORDER'S RECORDS AND THEREAFTER AS AN "EASEMENT OF THE RIGHT OF WAY FOR THE DRIVEWAY" WHICH SAID SO CALLED EASEMENT FOR DRIVEWAY LIES SOUTH OF ALL OF THE LOTS SHOWN IN THE ABOVE DESCRIBED SURVEY.

Nora Dietzel, Recorder of Deeds

Boone County, Missouri 800NE COUNTY MO JUN 2 1 2005

PARCEL NO. 2: PART OF THE SOUTHWEST QUARTER (SW1/4) OF THE SOUTHEAST QUARTER (SE1/4) OF SECTION THREE (3), TOWNSHIP IS (48) NORTH, RANGE TWELVE (12) WEST, MORE PARTICULARLY DESCRIBED AS FOLLOWS: FROM THE QUARTER (1/4) CORNER OF THE SOUTH SIDE OF SAID SECTION THREE (3); THENCE EAST ALONG THE SOUTH SECTION LINE 447.4 FEET TO THE POINT OF BEGINNING OF THIS DESCRIPTION; THENCE CONTINUING EAST ALONG THE SECTION LINE 110 FEETL THENCE 0 DEGREES 12'E, 300 FEET; THENCE WEST PARALLEL WITH THE SOUTH SECTION LINE 110 FEET; THENCE SO DEGREES 12'W, 300 FEET TO THE POINT OF BEGINNING.

The marriage between Richard French Taylor, Jr., and Jennifer Ann Taylor was dissolved by Order of the Boone County Circuit Court on the <u>17</u> day of May, 2005, in cause number 03FC166945, now on file with the Boone County Circuit Clerk's office located in Columbia, Missouri. The above-referenced property was transferred by agreement of the parties and subsequent order of the Court to Richard French Taylor, Jr., pursuant to the dissolution. Those court documents and the parties' agreement may be inspected at the office of the Boone County Circuit Clerk.

Tom Schauwecker Assessor

Parcel 12-413-19-00-019.00 01

Property Location 6121 N WAGON TRAIL RD

City

Road COMMON ROAD DISTRICT (CO)

School COLUMBIA (C1)

Library COL BC LIBRARY (L4)

BOONE COUNTY (F1)

Owner

TAYLOR RICHARD

Subdivision Plat Book/Page

Address

5750 N KIRCHER RD

Section/Township/Range

19 49 12

Care Of

Legal Description

TR 4 SUR 324-229 SUR 7614 PTNW

City, State, Zip COLUMBIA, MO 65202 - 6520

Lot Size

 30.00×265.00

Irregular Shape

Υ

Deeded Acreage

.26

Calculated Acreage

.00

Deed Book/Page

2751 0076 1858 0480 1353 0913 0291 0149

CURRENT APPRAISED

Totals

CURRENT ASSESSED

Totals

RESIDENCE DESCRIPTION

Type

Total

Type

Total

Year Built 1965 (ESTIMATE)

RESIDENTIAL

54,320

54,320

RESIDENTIAL

10,320

10,320

Use FOUR-PLEX (104)

Bedrooms 4

Main Area 2,000

Attic NONE (1)

Full Bath 4

Basement NONE (1)

Finished Basement Area 0

Half Bath 0

Total Rooms 12

Total Square Feet 2,000

Boone County Assessor

801 E. Walnut St., Rm 143 Columbia, MO 65201-7733

assessor@boonecountymo.org

Office Fax

(573) 886-4251 (573) 886-4254

366-2019

CERTIFIED COPY OF ORDER

STATE OF MISSOURI

August Session of the July Adjourned

Term. 2019

County of Boone

) ea.

In the County Commission of said county, on the

29th

day of

August

20 19

the following, among other proceedings, were had, viz:

Now on this day, the County Commission of the County of Boone does hereby authorize the Presiding Commissioner to sign the attached Finding of Public Nuisance and Order for Abatement of a public nuisance located at 4250 N Wyatt Lane, Lot 19, parcel #12-802-27-03-001.00 01.

Done this 29th day of August 2019.

ATTEST:

Brianna L. Lennon

Clerk of the County Commission

Daniel K. Atwill

Presiding Commissioner

Fred J. Parr

District I Commissioner

Janet M. Thompson

BEFORE THE COUNTY COMMISSION OF BOONE COUNTY, MISSOURI

In Re: Nuisance Abatement)	August Session
4250 N WYATT LN LT 19)	July Adjourned
Columbia, MO 65202)	Term 2019
·)	Commission Order No. 366-2019

FINDING OF PUBLIC NUISANCE AND ORDER FOR ABATEMENT

NOW on this 29th day of August 2019, the County Commission of Boone County, Missouri met in regular session and entered the following findings of fact, conclusions of law and order for abatement of nuisance:

Findings of Fact and Conclusions of Law

The County Commission finds as fact and concludes as a matter of law the following:

- 1. The Boone County Code of Health Regulations (the "Code") are officially noticed and are made a part of the record in this proceeding.
- 2. The City of Columbia/Boone County Health Department administrative record is made a part of the record in this proceeding and incorporated herein by reference. In addition, any live testimony of the official(s) of the department and other interested persons are made a part of the record in this proceeding.
- 3. A public nuisance exists described as follows: trash, rubbish and garbage on the premises.
- The location of the public nuisance is as follows: 4250 N WYATT LN LT 19, Columbia, MO, a/k/a parcel# 12-802-27-03-007.00 01, C & R subdivision plat 1 Lot 16, Section 27, Township 49, Range 12 as shown by deed book 3198 page 0149, Boone County
- 5. The specific violation of the Code is: trash, rubbish and garbage in violation of section 6.5 of the Code.
- The Health Director's designated Health Official made the above determination of the existence of the public nuisance at the above location. Notice of that determination and the requirement for abatement was given in accordance with section 6.10.1 of the Code on the 1st day of August 2019, to the property owner.
- 7. The above described public nuisance was not abated. As required by section 6.10.2 of the Code, the property owner was given notice of the hearing conducted this date before the Boone County Commission for an order to abate the above nuisance at government expense with the cost and expense thereof to be charged against the above described property as a special tax bill and added to the real estate taxes for said property for the current year.
- 8. No credible evidence has been presented at the hearing to demonstrate that no public nuisance exists or that abatement has been performed or is unnecessary; accordingly,

in accordance with section 6.10.2 of the Code and section 67.402, RSMo, the County Commission finds and determines from the credible evidence presented that a public nuisance exists at the above location which requires abatement and that the parties responsible for abating such nuisance have failed to do so as required by the Health Director or Official's original order referred to above.

Order For Abatement Chargeable As a Special Assessment To The Property

Based upon the foregoing, the County Commission hereby orders abatement of the above described public nuisance at public expense and the Health Director is hereby authorized and directed to carry out this order.

It is further ordered and directed that the Health Director submit a bill for the cost and expense of abatement to the County Clerk for attachment to this order and that the County Clerk submit a certified copy of this order and such bill to the County Collector for inclusion as a special assessment on the real property tax bill for the above described property for the current year in accordance with section 67.402, RSMo.

WITNESS the signature of the presiding commissioner on behalf Boone County Commission on the day and year first above written.

Boone County, Missouri

By Boone County Commission

Presiding Commissioner

ATTEST:

Boone County Clerk

Michael R Judd

4250 N Wyatt Ln

Health Department nuisance notice – timeline

7/8/19: Citizen complaint received

7/8/19: Initial inspection conducted

7/9/19: Notice of violation sent to owner, return receipt requested

8/1/19: Notice of violation posted in local newspaper

8/16/19: Hearing notice sent

8/27/19: Reinspection conducted – violation not abated – photographs taken at ~ 3:40 p.m.

Michael R Judd

4250 N Wyatt Ln

Health Department nuisance notice – timeline

7/8/19: Citizen complaint received

7/8/19: Initial inspection conducted

7/9/19: Notice of violation sent to owner, return receipt requested

8/1/19: Notice of violation posted in local newspaper

8/16/19: Hearing notice sent

8/27/19: Reinspection conducted – violation not abated – photographs taken at \sim 3:40 p.m.

Photographs taken $8/27/19 @ \sim 3:40 \text{ p.m.}$

4250 N Wyatt Ln Lot 19

Trash, rubbish and garbage









HEARING NOTICE

JUDD MICHAEL R 5716 SING DR COLUMBIA, MO 65202

An inspection of the property you own located at 4250 N Wyatt Ln Lot 19 (parcel # 12-802-27-03-007.00 01) was conducted on August 14, 2019 and revealed trash, rubbish and garbage on the premises. This condition was declared to be a nuisance and a violation of Boone County Public Nuisance Ordinance Section 6.5.

You are herewith notified that the a hearing will be held before the County Commission on August 29, 2019 at 1:30 p.m. in the County Commission Chambers at the Boone County Government Center, 801 E. Walnut Street, Columbia, Missouri. The purpose of this hearing will be to determine whether a violation exists. If the County Commission determines that a violation exists, it will order the violation to be abated.

If the nuisance is not removed as ordered, any property contributing to the nuisance is deemed forfeited, and the County Commission may have the nuisance seized, removed, and abated. All costs of seizure, removal, and abatement, plus administrative fees, will be assessed against the property in a tax bill. If the above nuisance condition has been corrected prior to the hearing, you do not have to appear for the hearing.

The purpose of these ordinances is to create and maintain a cleaner, healthier community. If you have any questions, please do not hesitate to contact our office. If you are not the owner or the person responsible for the care of this property, please call our office at the number listed at the bottom of this letter.

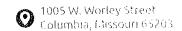
Sincerely,

Garth Baker

Environmental Public Health Specialist

This notice deposited in the U.S. Mail, first class postage paid on the _____ day of August 2019 by

DIR







AFFIDAVIT OF PUBLICATION

STATE OF MISSOURI) ss. County of Boone

I, Ellen Ferrell, being duly sworn according to law, state that I am one of the publishers of the Columbia Daily Tribune, a daily newspaper of general circulation in the County of Boone, State of Missouri, where located; which newspaper has been admitted to the Post Office as periodical class matter in the City of Columbia, Missouri, the city of publication; which newspaper has been published regularly and consecutively for a period of three years and has a list of bona fide subscribers, voluntarily engaged as such, who have paid or agreed to pay a stated price for a subscription for a definite period of time, and that such newspaper has complied with the provisions of Section 493.050, Revised Statutes of Missouri 2000, and Section 59.310, Revised Statutes of Missouri 2000. The affixed notice appeared in said newspaper on the following consecutive issues:

owing consceam	C ISSUER
1st Insertion	August 1, 2019
2nd Insertion	
3rd Insertion	
4th Insertion	
5th Insertion	
6th Insertion	
7th Insertion	
8th Insertion	
9th Insertion	
10th Insertion	
11th Insertion	
12th Insertion	
13th Insertion	
14th Insertion	
15th Insertion	
16th Insertion	
17th Insertion	
18th Insertion	
19th Insertion	
20th Insertion:	
21st Insertion:	
22nd Insertion:	
	By: (cllw Mycmll)
61.06	Filen Ferrell /

Subscribed & sworn to before me this



SANDRA L. ROTHER My Commission Expires September 9, 2019 Boone County Commission #15638071

NOTICE OF DECLARATION OF


PUBLIC NUISANCE AND ORDER OF ABATEMENT

JUDD MICHAEL R **5716 SING DR** COLUMBIA, MO 65202

In accordance with section 67.402 RSMo and section 6.10, Boone County Code of Health Regulations, the undersigned gives notice to the above named persons or entities that the following described real property is hereby declared to contain the following described public nuisance which is ordered abated within 15 days of the date of this notice, and that if such abatement does not occur, then such nuisance may be ordered abated by action of the Columbia/Boone County Department of Public Health, with the cost thereof to be the subject of a special tax bill against the property subject to abatement.

Property Description: 4250 N Wyatt Ln. Lot 19 as shown by deed book 3198 page 0149

Type of Nuisance: trash, rubbish and garbage.



4599 4006 0000 0400 0TOZ



CITY OF COLUMBIA/BOONE

Department of Public Health and Huma Environmental Heath

1005 W. Worley Street P.O. Box 6015 Columbia, Missouri 65205-6015

CERTIFIED MAIL® 🗸



7018 0040 0000 9884 6654

HAZARD AND/OR NUISANCE AN

JUDD MICHAEL R 5716 SING DR COLUMBIA, MO 65202

UNE 65205>6015 6520286833 R J Min

531 DE 1

3#8#/81/19

RETURN TO SENDER UNCLAIMED UNABLE TO FORWARD

C: 65205601515

*1149-01105-09-37





NOTIFICATION OF DETERMINATION OF PUBLIC HEALTH HAZARD AND/OR NUISANCE AND ORDER FOR ABATEMENT

JUDD MICHAEL R 5716 SING DR COLUMBIA, MO 65202

An inspection of the property you own located at own located at 4250 N WYATT LN LOT 19 (parcel # 12-802-27-03-007.00 01) was conducted on July 8, 2019 and revealed trash, rubbish and garbage on the premises.

This condition is hereby declared to be a public nuisance. You are herewith notified that you must begin correcting this condition within 7 days of receipt of this notice and order and that if the above nuisance condition has not been fully corrected within 15 days after the receipt of this notice, an additional enforcement action will result for violation of Boone County Public Nuisance Ordinance Section 6.5. A reinspection will be conducted at the end of the 15-day period. If the above nuisance condition has not been fully corrected by that time, a hearing before the Boone County Commission will be called to determine whether a violation exists. If the County Commission determines that a violation exists and the nuisance has not been removed as ordered under this notice, any property contributing to the nuisance is deemed forfeited, and the County Commission may have the nuisance seized, removed, and abated with the cost of such seizure, removal and abatement, plus administrative fees, charged against the property in a special tax bill. In addition, a complaint may be filed against you in Circuit Court. If the above nuisance condition has been corrected within the 15-day period, no further action is necessary.

The purpose of these ordinances is to create and maintain a cleaner, healthier community. If you have any questions, please do not hesitate to contact our office. If you are not the owner or the person responsible for the care of this property, please call our office at the number listed at the bottom of this letter. Your cooperation is greatly appreciated.

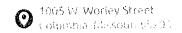
Sincerely

Garth Baker

Environmental Public Health Specialist

This notice deposited in the U.S. Mail certified, return receipt requested on the 4th day of July 2019 by 2019.









Boone County, Missouri
Unofficiate and Granto #1.2007021108 Book:3198 Page:149
Grantor BRADSHAW, CHARLOTTE L
Grantee JUDD, MICHAEL R

Instrument Type QTCL
Recording Fee \$27.00 S
No of Pages 2

Bettle Johnson, Recorder of Deeds

QUIT-CLAIM DEED

THIS INDENTURE, Made and entered jute this 13 day of Qug A.D. Two Thousand and 07, by and
between Charlotte L Bradshaw (Grantor)
MICHAEL R. JUDD
(Grantee)
(Grantee's mailtings address) 5716 SING DR. COLUMBIA, MO 65202
County, State of Sour Party or parties of the Second Part: WITNESSETH, That the said party or parties of the First Part in consideration of the sum of ten dollars and other valuable considerations paid by the said party or parties of Second Part, the receipt of which is hereby acknowledged, done or do by these presents, Remise, Release and forever Quit Claim, unto the said party or parties of the Second Part, the following described real
entate, lying, being and situate in the County of Boone and State of Missouri, to-wit: Lot Sixteen (16) of Lot Sixteen (16) of
Final plate and R SubDivision plat No. 1 as shown by Plat ecorded in plat Book 10, Page 146, Records of Book County, nissouri, being part of the West Half (w/z) of the South Bast Onarter (SE4) of Section 27, Township 49 North, Range 12 West, Boone County, Missouri.
nissouri, being part of the West Half (WS) of the
Southwast Ovarter(SE4) of Section 27, Township 49
North, Range 12 West, Boone County, Missouri.
TO HAVE AND TO HOLD the same with all the rights and immunities, privileges and appurtenances thereto belonging, unto be said party or parties of the Second Part, and their heirs and assigns, POREVER; so that neither the said party or parties of he First Part, nor their heirs, nor any other person or persons for them or in their name—or behalf, shall or will hereafter claims or demand any right or title to the aforesaid premises or any part thereof but they and every one of them shall, by these resents, he excluded and foreway hereafter.
IN WITNESS WHEREOF, The said party or parties of the First Part has or have hereunto set their hand or hands the day and year first above written.
Vitnes (Mailettelland Viou)
Chatic lett of Rus Och A 1)

ALL SIGNATURES MUST HAVE THE NAME TIPED OR PRINTED UNDERNEATED

Boone County, Missouri Boone County, Missouri

STATE OF MISSOURI COUNTY OF BOOR		ial Document	
On this 13Th day of	Angust	, 20 before me personally appeared	Charlotte L.
Bradshaw	<i></i>	to me known to be the person or persons d	escribed in and who execute
the foregoing instrument, and	acknowledged that the	ey executed the same as their free act and deed	•
(Scal)	offici above	erm expires S-27-2010	AN Seal

Tom Schauwecker Assessor

Parcel 12-802-27-03-007.00 01

Property Location 4250 N WYATT LN LT 19

City

Road COMMON ROAD DISTRICT (CO)

School COLUMBIA (C1)

Library COL BC LIBRARY (L4)

BOONE COUNTY (F1)

Owner

JUDD MICHAEL R

Subdivision Plat Book/Page 0010 0146

Address

5716 SING DR

City, State, Zip COLUMBIA, MO 65202

Section/Township/Range 27 49 12

Care Of

Legal Description

C & R SD PLAT 1

LOT 16

Lot Size

 70.00×130.00

Irregular Shape

Deeded Acreage

.00

Calculated Acreage

.00

Deed Book/Page

3198 0149 2702 0072 1837 0524 0478 0665

CURRENT APPRAISED

CURRENT ASSESSED

RESIDENCE DESCRIPTION

Type

Total

Type

Total

Year Built 2000

Use

RESIDENTIAL Totals 8,930

8,930

RESIDENTIAL

Totals

1,696

1,696

Basement 0

Attic 0

Bedrooms 0

Main Area 0

Full Bath 0 Finished Basement Area 0

Half Bath 0

Total Rooms 0

Total Square Feet 0

Boone County Assessor

801 E. Walnut St., Rm 143 Columbia, MO 65201-7733

assessor@boonecountymo.org

Office

(573) 886-4251

Fax

(573) 886-4254

CERTIFIED COPY OF ORDER

STATE OF MISSOURI

August Session of the July Adjourned

Term. 2019

County of Boone

) ea.

In the County Commission of said county, on the

29th

day of

August

2019

the following, among other proceedings, were had, viz:

Now on this day the County Commission of the County of Boone does hereby release the Performance Bond from Liberty Mutual Insurance Company in the amount of \$26,760.10. Said bond was issued on behalf of Oil Investments RTK, LLC for stormwater improvements located at 1505 W. Route K, Columbia, Missouri. The work has been completed as required. The original Commission Order accepting the Performance Bond is 10-2019.

Done this 29th day of August 2019.

ATTEST:

Brianna L. Lennon

Clerk of the County Commission

Daniel K. Atwill

Presiding Commissioner

Fred J. Parry

District | Commissioner

Janet M. Thompson

CERTIFIED COPY OF ORDER

STATE OF MISSOURI

August Session of the July Adjourned

Term. 2019

County of Boone

In the County Commission of said county, on the

29th

day of

August

20 19

the following, among other proceedings, were had, viz:

Now on this day, the County Commission of the County of Boone does hereby receive and accept the following subdivision plat and authorizes the Presiding Commissioner to sign it:

Double G Estates. S17-T46N-R12W. A-2. John D. Glascock Trust, owner. David W. Borden, surveyor.

Done this 29th day of August 2019.

ATTEST:

Brianna L. Lennon

Clerk of the County Commission

Daniel K. Atwill

Presiding Commissioner

District I Commissioner

Janet\M. Thompson

369-2019

CERTIFIED COPY OF ORDER

STATE OF MISSOURI

August Session of the July Adjourned

Term. 2019

County of Boone

ea.

In the County Commission of said county, on the

29th

day of

August

20 19

the following, among other proceedings, were had, viz:

Now on this day, the County Commission of the County of Boone does hereby authorize the following new assets purchase by the Information Technology Department:

PC and Monitor - County Clerk's Office

Done this 29th day of August 2019.

ATTEST:

Brianna L. Lennon

Clerk of the County Commission

Daniel K. Atwill

Presiding Commissioner

Fred J. Parry

District I Commissioner

Janet M. Thompson



BOONE COUNTY

Department of Information Technology

ROGER B. WILSON BOONE COUNTY GOVERNMENT CENTER 801 E. Walnut, Room 220 Columbia, MO 65201-4890 573-886-4315

Aron Gish

Director

DATE:

August 29, 2019

TO:

Dan Atwill, Presiding Commissioner Fred Parry, District I Commissioner

Janet Thompson, District II Commissioner

FROM:

Aron Gish, IT Director

SUBJECT:

Request to purchase new assets - PC and Monitor

CC:

June Pitchford, County Auditor Caryn Ginter, Budget Analyst Brianna Lennon, County Clerk

The purpose of this request is to seek approval to purchase two new assets which are an additional PC and monitor for the Clerk's Office. This PC and monitor will be used in Voter Registration for the election equipment.

A budget revision has been prepared transferring funds from Department 2320 (Election Equip Replcmnt Actvty) and account 92300 (Replcment Mach & Equip) to Department 2320 (Election Equip Replcmnt Actvty) and account 92301 (Replc Computer Hardware) for this purchase of \$996.91.

Surplus Tags #15572 (PC) and #15569 (Monitor)

Total Purchase: \$996.91

Thank you for your consideration.

QUOTE CONFIRMATION



DEAR RYAN IRISH,

Thank you for considering CDW•G for your computing needs. The details of your quote are below. Click here to convert your quote to an order.

QUOTE #	QUOTE DATE	QUOTE REFERENCE	CUSTOMER #	GRAND TOTAL
KVPQ972	8/22/2019	KVPQ972	8935081	\$996.91

QUOTE DETAILS				
ITEM	QTY	CDW#	UNIT PRICE	EXT. PRICE
HP EliteDesk 800 G4 - SFF - Core i5 8500 3 GHz - 8 GB - 256 GB - US	1	5143643	\$820.00	\$820.00
Mfg. Part#: 4DP54UT#ABA				
UNSPSC: 43211508				
Contract: Sourcewell Formerly NJPA 100614#CDW Tech Catalog (100614#CDW)				
Crucial - DDR4 - 8 GB - DIMM 288-pin - unbuffered	1	4757158	\$31.06	\$31.06
Mfg. Part#: CT8G4DFS8266				
UNSPSC: 32101602				
Contract: Sourcewell Formerly NJPA 100614#CDW Tech Catalog (100614#CDW)				
Tripp Lite Displayport Cable w/ Latches Digital A/V 4K 6' EXCLUSIVE PRICE	1	1561875	\$8.43	\$8.43
Mfg. Part#: P580-006				
UNSPSC: 26121604				
Contract: Sourcewell Formerly NJPA 100614#CDW Tech Catalog (100614#CDW)				
Samsung SE450 S24E450DL 23.6" LED-backlit LCD - Black	1	3740796	\$137.42	\$137.42
Mfg. Part#: S24E450DL				
UNSPSC: 43211902				
Contract: Sourcewell Formerly NJPA 100614#CDW Tech Catalog (100614#CDW)				

PURCHASER BILLING INFO	SUBTOTAL	\$996.91	
Billing Address:	SHIPPING	\$0.00	
BOONE COUNTY IT DEPT 801 E WALNUT ST RM 220	SALES TAX	\$0.00	
COLUMBIA, MO 65201-4890 Phone: (573) 886-4315	GRAND TOTAL	\$996.91	
Payment Terms: Net 30 Days-Govt State/Local DELIVER TO	Please remit payments to:		
Shipping Address: BOONE COUNTY IT DEPT 801 E WALNUT ST RM 220 COLUMBIA, MO 65201-4890 Phone: (573) 886-4315 Shipping Method: UPS Ground (2- 3 Day)	CDW Government 75 Remittance Drive Suite 1515 Chicago, IL 60675-1515		

Need	Assistance?	CDW+G SALES CONTACT IN	FORMATION	
Tom Doherty	I	(866) 626-8514	I	tomdohe@cdwg.com

370-2019

CERTIFIED COPY OF ORDER

STATE OF MISSOURI

August Session of the July Adjourned

Term. 2019

County of Boone

ea.

In the County Commission of said county, on the

29th

day of

August

20 19

the following, among other proceedings, were had, viz:

Now on this day, the County Commission of the County of Boone does hereby certify that we have examined the attached statement of the surplus from sale of delinquent lands held the 26th day of August 2019 and approve the same.

Done this 29th day of August 2019.

ATTEST:

Brianna L. Lennon

Clerk of the County Commission

Daniel K. Atwill

Presiding Commissionen

Fred I Parry

District I Commissioner

Janet M. Thompson

2019 BOONE COUNTY LAND SALE SURPLUS

Brian McCollum, Collector of Revenue, Boone County, Missouri, declares the sum of \$170,980.29 (One Hundred Seventy Thousand Nine Hundred Eighty Dollars and Twenty-Nine Cents) to be the surplus amount from the sale held August 26, 2019, for the purpose of satisfying taxes, special assessments, interest and costs on lots and lands having more than one year delinquency on real estate taxes and special assessments. Said sum shall be turned over to the Boone County Treasurer to be held for benefit of school fund unless claimed by owner prior to three years from date of sale. §140.230, RSMo

Owner: Joyce Whipple Parcel: 03-209-00-01-028.00 Purchaser: Abdullah Mustafa	Sec 04 T51 R12 S HICKS ST Tract in SW¼ of Sec 4 T51N R12W being all of the tract desc rec QTCL Book/Page 1482/310 & desc as: Beg at SE cor of intersection of Allen St & Patten St as shown by original town of Sturgeon SD; thence SEly with an extension of the S ROW line of said Patten St to a point on E line of said SD; thence S along said E line to the intersection of the extension of the S line of the N½ of B3 of said SD & said E line; thence NWly along the extension of said S line to a point on the E ROW line of said Allen St; thence NELy along said ROW line to POB	Sold Taxes & Costs Surplus	\$ \$ \$	850.00 327.03 522.97
Owner: Mary E Roddy	Sec 15 T51 R11	Sold	\$	2,300.00
Parcel: 04-508-00-07-014.00	619 E HEAD ST	Taxes & Costs	\$	1,354.21
Purchaser: Charles Stidham	L10 & E½ L9 Head's Addn to City of Centralia as shown in Plat Book/Page 63/588	Surplus	\$	945.79
Owner: Cynthia L Spano	Sec 13 T50 R12	Sold	 \$	3,100.00
Parcel: 07-607-00-005.00	120 ELAINE AVÉ	Taxes & Costs	\$	2,667.04
Purchaser: John S Landers	A small tract in the SW¼ NW¼ of Sec 13 T50N R12W in Hallsville desc as: Beg at SW cor of NW¼ of said Sec 13, thence N87°30′E, 350.4′, thence N00°30′E, 309.57′ to P0B, thence continuing N00°30′E, 72.57′, (being point 2 of Sur Book/Page 392-584) thence N85°00′E, 221.70′ (to point 3 of said sur), thence S00°30′W, 77.19′, thence S87°30′W, 221.55′ to cor & P0B as rec WD Book/Page 683/34	Surplus	\$	432.96
Owner: Michael Blake	Sec 25 T49 R13	Sold	\$	45,000.00
Parcel: 11-907-25-01-074.00	4900 N SANDKER CT	Taxes & Costs	\$	3,232.54
Purchaser: Karanbir Singh Sandhu	L71 of the Lot Line Adjustment Survey of Crestwood Hills SD as rec in Plat Book/Page 30/44	Surplus	\$	41,767.46
Owner: James Edward Cook Sr & Ina Lee Cook	Sec 20 T49 R12	Sold	\$	2,210.65
Parcel: 12-415-20-01-078.00	6005 N KENT DR	Taxes & Costs	\$	2,210.65
	L120 Gregory Heights SD Addn #3, Replat #1 as shown by Plat Book/Page 10/37	Surplus	\$	-
Owner: R & L Investment Holdings LLC	Sec 20 T49 R12	Sold	\$	
Parcel: 12-415-20-02-018.00	2510 E OAKBROOK DR A+B	Taxes & Costs	\$	807.25
Purchaser: Just Waived LLC	L22 Morris SD #2 as shown by Sur Book/Page 388-740	Special Assmt	\$	3,847.96
Bid Amount - \$4,655.21 - Not Paid SALE VOIDED	, , ,	Surplus	\$	-
Owner: Laura Elizabeth Zimmerman Kump	Sec 31 T49 R12	Sold	\$	40,000.00
Parcel: 12-703-00-06-131.00	3800 SADDLEBROOK PL-UNIT 604	Taxes & Costs	. \$	3,241.95
Purchaser: Karanbir Singh Sandhu	Unit 604 of Building 6-6 of Spencer's Crest Condominiums as shown and desc in Spencer's Crest Condominiums Plat 15 shown as 'Exhibit A' in 14th Amendment to Declaration of Condominium rec in Book/Page 2016/195	Surplus	\$	36,758.05
Owner: Kenneth B Betz	Sec 07 T48 R12	Sold	\$	35,000.00
Parcel: 17-113-00-34-002.00	1403 WILKES BLVD	Taxes & Costs	\$	1,752.74
Purchaser: H Fred Christman	L3 CHF Werz' SD of the N part of Lts 1, 2 & 3 in Turner's Addn to City of Columbia as shown in Plat Book/Page 2/12	Surplus	\$	33,247.26
Owner: Gary M Todd Revocable Inter-Vivos	Sec 08 T48 R12	Sold	\$	37,000.00
Trust	1109 EASTLAND CIR	Taxes & Costs	φ \$	2,468.90
Parcel: 17-115-00-03-003.00 Purchaser: Karanbir Singh Sandhu	S 45.0' of L2 and N 25.0' of L3 in Eastwood Hills SD, a part of L14 of Gordon and Conley's Plat and SD, as shown in Plat Book/Page 4/28		\$	34,531.10

Owner: Robert Quinn Davis	Sec 10 T48 R12	Sold	\$ 709.00
Parcel: 17-204-10-00-015.00	E ST CHARLES RD	Taxes & Costs	\$ 709.00
Purchaser: Abdullah Mustafa	Deeded 0.08 Acres Part of E½ of SW¼, Sec 10 T48 R12 desc as: Beg at cor of E½ of SW¼ of Sec 10 T48 R12, thence E along the ¼ sec line, 122.33′ to a point on the county road; thence in a SWly direction along the line of said county road 136.62′ to a point on the W line of the E½ of SW Sec 10; thence Nly along the said W line 59.44′ to POB as shown in Sur	ne N	\$
	Book/Page 358-397		
Owner: Christine L Holliday	Sec 04 T48 R12	Sold	\$ 25,000.00
Parcel: 17-206-00-04-021.00	1912 BOYD LN	Taxes & Costs	\$ 2,225.30
Purchaser: Morched Ben-Ayed	L33 Zaring Acres SD #2 as shown in Plat Book/Page 5/74	Surplus	\$ 22,774.70

In witness whereof I have hereunto set my hand and seal, this _____ day of August 2019

Brian-McConium

Collector of Revenue, Boone County, Missouri

Subscribed and sworn to before me this 27th day of August 2019

Brianna L. Lennon

County Clerk of Boone County, Missouri

CERTIFIED COPY OF ORDER

STATE OF MISSOURI

August Session of the July Adjourned

Term. 2019

County of Boone

ea.

In the County Commission of said county, on the

29th

day of

August

2019

the following, among other proceedings, were had, viz:

Now on this day, the County Commission of the County of Boone does hereby approve the Organizational Use of the Boone County Government Center Chambers by Baha'i Faith Community on October 26, 2019 from 11:30 am to 8:30 pm.

Done this 29th day of August 2019.

ATTEST:

Brianna L. Lennon

Clerk of the County Commission

Daniel K. Atwill

Presiding Commissioner

Fred J. Parry

District I Commissioner

Janet M. Thompson

Daniel K. Atwill, Presiding Commissioner **Fred J. Parry,** District I Commissioner **Janet M. Thompson,** District II Commissioner



Roger B. Wilson Boone County Government Center 801 East Walnut, Room 333 Columbia, MO 65201-7732 573-886-4305 • FAX 573-886-4311

Boone County Commission

APPLICATION FOR ORGANIZATIONAL USE OF BOONE COUNTY CONFERENCE ROOMS

The undersigned organization hereby applies for a use	permit to use B	oone County Gover	rnment conference rooms as follows:	
Organization: Bahai		***************************************		
Address: 205 Blue Sky Court				
City: Columbia	_State: MO	ZIP Co	ode65203	
Phone:573-445-6853	Webs	site: <u>www.columbian</u>	nobahai.org	
Individual Requesting Use: Farah Nieuwenhuizen				
Facility requested: x□ Chambers □ Room 301	□Room 311	□Room 332	□Centralia Clinic	
Event: Bahai celebration of holy days				
Description of Use (ex. Speaker, meeting, reception):_	,Speaker and re	eception,	May page 40 and	
Date(s) of Use: Saturday October 26/2019				
Start Time of Setup: 11:30am	AM/PM	Start Time of Eve	nt: 12 Noon AM	1/PM
End Time of Event: 8:00 pm	_AM/PM	End Time of Clea	nup: 8:30pmAN	1/PM
4. To conduct its use in such a manner as5. To indemnify and hold the County of B	or replacement of to not unreasonate oone, its officers its of any kind of or property dama	of damaged property bly interfere with Bo or, agents and employ or nature including co age incurred by anyon	including carpet and furnishings in rooms. cone County Government building function tees, harmless from any and all claims, demands, litigation expenses, attorney fees, judgm	ands,
Organization Representative/Title: Assistant secreta	ry			
Phone Number:573-445-6853	Date	of Application, Aug	rust 25/2019	
Email Address: farahn19@yahoo.com				
Applications may be submitted in person or by MO 65201 or b		ne County Commi mission@boonecou		bia,
PERMIT FOR ORGANIZATIONAL USI The County of Boone hereby grants the above applica above permit is subject to termination for any reason	ition for permit i	n accordance with th	he terms and conditions above written. The	e
ATTEST: Bhanna S. Lennon M. County Clerk DATE: 8.29.19		BOONE COUNTY County Commis	NTY, MISSOURI ssioner	
DATE: 8 29 19	AA-AA-AA			

CERTIFIED COPY OF ORDER

STATE OF MISSOURI

August Session of the July Adjourned

Term. 2019

County of Boone

In the County Commission of said county, on the

29th

day of

August

2019

the following, among other proceedings, were had, viz:

Now on this day, the County Commission of the County of Boone does hereby approve the Organizational Use of the Boone County Government Center Room 301 by the Missouri Association of Prosecuting Attorneys – Best Practices Committee for Special Victims on September 19, 2019 from 10:15 am to 3:00 pm.

Done this 29th day of August 2019.

ATTEST:

Brianna L. Lennon

Clerk of the County Commission

Daniel K. Atwill

Presiding Commissioner

District I Commissioner

Janet M. Thompson

Daniel K. Atwill, Presiding Commissioner **Fred J. Parry,** District I Commissioner **Janet M. Thompson,** District II Commissioner



Roger B. Wilson Boone County Government Center 801 East Walnut, Room 333 Columbia, MO 65201-7732 573-886-4305 • FAX 573-886-4311

Boone County Commission

APPLICATION FOR ORGANIZATIONAL USE OF BOONE COUNTY CONFERENCE ROOMS

The undersigned organization hereby applies for a use	permit to use Boone County Government conference rooms as follows:
Organization: Missouri Association of Prosecuting	Attorneys - Best Practices Committee for Special Victims
Address: 102 N Main	
City: Gallatin	State: MO ZIP Code64640
Phone: (660)663-3300 ext 6	_Website:
Individual Requesting Use: Annie Gibson	Position in Organization: Chair of Committee, Secretary of Board
Facility requested: ☐ Chambers XX Room 301	□Room 311 □Room 332 □Centralia Clinic
Event: Committee meeting	
Description of Use (ex. Speaker, meeting, reception):	Meeting to develop Best Practices
Date(s) of Use: 9.19.29	
Start Time of Setup: 10:15 a.m.	AM/PM Start Time of Event: 10:30 a.m.
End Time of Event: 3 p.m.	AM/PM End Time of Cleanup: 3 p.m.
 To remove all trash or other debris that it To repair, replace, or pay for the repair of To conduct its use in such a manner as to To indemnify and hold the County of Bodamages, actions, causes of action or suit 	es and county policies in using Boone County Government conference rooms. may be deposited (by participants) in rooms by the organizational use. or replacement of damaged property including carpet and furnishings in rooms. o not unreasonably interfere with Boone County Government building functions. cone, its officers, agents and employees, harmless from any and all claims, demands, its of any kind or nature including costs, litigation expenses, attorney fees, judgments, or property damage incurred by anyone participating in or attending the in this application.
Organization Representative/Title: Annie C	Gibson - Committee chair
Phone Number: (660)663-3300 ext 6	Date of Application:8.27.2019
	s.mo.gov mail to the Boone County Commission, 801 E. Walnut, Room 333, Columbia, y email to commission@boonecountymo.org.
The County of Boone hereby grants the above applica-	E OF BOONE COUNTY GOVERNMENT CONFERENCE ROOMS tion for permit in accordance with the terms and conditions above written. The by duly entered order of the Boone County Commission.
ATTEST:	BOONE COUNTY, MISSOVRI
Branna J. Kennen ner County Clerk DATE: 8-29-19	County Commissioner
DATE: 8-29-19	